

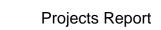
County	Program	Route	Project Description	Length (mi.)	Est. Cost to Completion
ANDERSON	Local Bridges	0A460	MEADOW ST. BRIDGE OVER RIGHT FORK COAL CREEK	0.010	\$425,000
ANDERSON	State Bridges	SR-61	STATE HWY. 61 BRIDGE OVER BRUSHY CREEK	0.010	\$2,234,000
ANDERSON	State Bridges	US-25W (SR- 9)	US-HWY. 25W BRIDGE OVER BULL RUN CREEK	0.010	\$4,802,000
ANDERSON	Local Bridges	4365	BRIAR CLIFF AVE. BRIDGE OVER BRANCH	0.010	\$254,000
ANDERSON	Local Bridges	0A276	OLD STATE CIR. BRIDGE OVER BULL RUN CREEK	0.000	\$2,419,000
ANDERSON	Rural Access	SR-170	FROM SR-9/US-25W (CLINTON HWY) TO SR-162 (OAK RIDGE HIGHWAY)	6.180	\$88,320,000
ANDERSON	Technology	I-75	ITS INSTRUMENTATION AT SR-61 (ANDERSONVILLE HWY., EXIT 122) INTERCHANGE	0.100	\$500,000
BEDFORD	Local Bridges	0A468	HORSE MOUNTAIN RD. BRIDGE OVER PANNELL CREEK	0.010	\$490,000
BEDFORD	Local Bridges	0A233	ROWESVILLE CHURCH RD. BRIDGE OVER SHIPPMAN CREEK	0.010	\$640,000
BEDFORD	Local Bridges	0A170	KELLERTOWN RD. BRIDGE OVER STRAIGHT CREEK	0.010	\$235,000
BEDFORD	State Bridges	SR-269	NORMANDY TO TULLAHOMA RD. BRIDGE OVER CARR BRANCH	0.010	\$121,000
BEDFORD	State Bridges	US-41A (SR- 16)	US-41A BRIDGE OVER HOOK CREEK	0.010	\$2,287,000
BEDFORD	State Bridges	SR-64	WALKING HORSE PKWY. BRIDGE OVER SUGAR CREEK	0.010	\$3,176,000
BEDFORD	Local Bridges	0A048	ROY MOORE RD. BRIDGE OVER NORTH FORK CREEK	0.010	\$280,000
BEDFORD	Local Bridges	0A122	GREGORY MILL RD. BRIDGE OVER FALL CREEK	0.010	\$1,372,000
BEDFORD	Local Bridges	0A664	OLD HWY. 64 BRIDGE OVER STOKES BRANCH	0.010	\$1,003,000

Data current as of 12/5/2016 1 of 60



County	Program	Route	Project Description	Length (mi.)	Est. Cost to Completion
BEDFORD	Local Bridges	0A390	FOSTERVILLE RD. BRIDGE OVER BELL BUCKLE CREEK	0.010	\$175,000
BEDFORD	Rural Access	SR-437	(SHELBYVILLE BYPASS) FROM US-231 (SR-10) TO US-41A (SR-16)	3.080	\$78,400,000
BEDFORD	Rural Access	US-41A (SR- 16)	(MADISON ST.) FROM SR-64 EAST OF SHELBYVILLE TO JENKINS ROAD	2.160	\$24,700,000
BENTON	Local Bridges	0A197	FRAZIER ST. BRIDGE OVER CHARLIE CREEK	0.010	\$239,000
BENTON	Local Bridges	1753	SULPHUR CREEK RD. BRIDGE OVER SULPHUR CREEK	0.010	\$89,000
BENTON	State Bridges	SR-147	DANVILLE RD. BRIDGE OVER DRY CREEK	0.010	\$218,000
BENTON	Local Bridges	911	LOWER SANDY RD. BRIDGE OVER RAMBLE CREEK, LM 15.72	0.000	\$1,883,751
BENTON	Local Bridges	0A439	FERN AVE. BRIDGE OVER CANE CREEK	0.010	\$479,000
BENTON	Local Bridges	0A156	MT. ZION CHURCH RD. BRIDGE OVER SULPHUR CREEK	0.010	\$341,000
BENTON	Rural Access	US-70 (SR-1)	FROM CAMDEN BYPASS TO TENNESSEE RIVER	3.950	\$37,360,086
BENTON	Maintenance	I-40	BENTON COUNTY REST AREA RENOVATION	0.100	\$3,750,000
BENTON	Interstate	I-40	FROM DECATUR-BENTON COUNTY LINE TO SR-191 (BIRDSONG RD.)	7.040	\$91,650,000
BENTON, HOUSTON	Rural Access	SR-147	FERRY SERVICE ACROSS THE TENNESSEE RIVER, SR-69A TO SR-147	0.510	\$700,000
BLEDSOE	Local Bridges	0A310	RAY HIXSON RD. BRIDGE OVER BRANCH	0.010	\$455,000
BLEDSOE	Local Bridges	2174	OLD HWY. 28 BRIDGE OVER SWAFFORD BRANCH	0.010	\$172,000
BLEDSOE	Local Bridges	0A068	ALVIN YORK HWY. BRIDGE OVER BRANCH	0.010	\$220,000

Data current as of 12/5/2016 2 of 60





County	Program	Route	Project Description	Length (mi.)	Est. Cost to Completion
BLOUNT	Trade	US-129 (SR- 115)	(RELOCATED ALCOA HIGHWAY) FROM SR-162 (PELLISSIPPI PARKWAY) TO EXISTING SR-115 AT SINGLETON STATION ROAD	1.730	\$35,000,000
BLOUNT	Trade	US-129 (SR- 115)	(ALCOA HIGHWAY) FROM PELLISSIPPI PARKWAY (SR-162) TO NORTH OF LITTLE RIVER	1.800	\$47,600,000
BLOUNT	Trade	US-129 (SR- 115)	(RELOCATED ALCOA HIGHWAY) FROM PROPOSED INTERCHANGE AT TYSON BOULEVARD TO SR-162 (PELLISSIPPI PARKWAY) (RE-BUDGETED-ROW)	2.500	\$74,530,884
BLOUNT	Trade	US-129 (SR- 115)	(US-129 BYPASS) FROM SR-73 (LAMAR ALEXANDER PKWY) TO SR-35	3.800	\$6,000,000
BLOUNT	Trade	US-129 (SR- 115)	(RELOCATED ALCOA HIGHWAY) FROM HALL ROAD (SR-35), SOUTH OF AIRPORT ROAD TO PROPOSED INTERCHANGE AT TYSON BOULEVARD	0.520	\$35,000,000
BLOUNT	Urban Growth	SR-162	(PELLISSIPPI PKWY) FROM SR-33 TO SR-73 (US-321) (RE-BUDGETED-ROW&STAGE CONST)	4.410	\$61,049,200
BLOUNT	Urban Growth	SR-336	(MONTVALE RD.) FROM MONTVALE STATION ROAD TO SR-73 (LAMAR ALEXANDER PKWY).	0.580	\$11,800,000
BLOUNT, KNOX	Technology	US-129 (SR- 115)	ITS EXPANSION FROM I-140 IN BLOUNT COUNTY TO CHEROKEE TRAILS IN KNOX COUNTY	7.380	\$2,216,000
BLOUNT, KNOX	Technology	I-140	ITS EXPANSION FROM I-140 MM 2 TO SR-115 (US-129, ALCOA HWY., EXIT 11)	19.250	\$3,755,000
BLOUNT, SEVIER	Rural Access	FOOTHILLS PARKWAY	(MISSING LINK) FROM US-321 NEAR WALLAND TO US-321 NEAR WEARS VALLEY (JOINT PROJECT WITH NATIONAL PARKS SERVICE)	20.660	\$15,000,000
BRADLEY	Local Bridges	2265	CHATATA VALLEY RD. BRIDGE OVER CHATATA CREEK	0.010	\$1,052,000
BRADLEY	Local Bridges	4615	20TH ST. N.E. BRIDGE OVER LITTLE CHATTA CREEK	0.010	\$625,000
BRADLEY	Local Bridges	0D947	TUNNEL HILL RD. BRIDGE OVER BLACK FOX CREEK	0.010	\$167,000
BRADLEY	Local Bridges	0A062	BRYMER CREEK RD. BRIDGE OVER BRYMER CREEK	0.010	\$595,000

Data current as of 12/5/2016 3 of 60



County	Program	Route	Project Description	Length (mi.)	Est. Cost to Completion
BRADLEY	State Bridges	SR-60	GEORGETOWN RD. N.W. BRIDGE OVER CANDIES CREEK	0.010	\$5,480,000
BRADLEY	Local Bridges	0A003	LEAD MINE VALLEY RD. BRIDGE OVER BLACK FOX CREEK	0.010	\$470,000
BRADLEY	Local Bridges	0A234	PLEASANT GROVE PL. BRIDGE OVER CANDIES CREEK	0.010	\$961,000
BRADLEY	Urban Growth	US-11 (SR-2)	(N. LEE HWY.) FROM NEAR ANATOLE LANE TO SR-308 IN CHARLESTON	4.370	\$36,708,000
BRADLEY	Urban Growth	SR-60	(GEORGETOWN RD. NW) FROM 4-LANE NORTH OF I-75 (WESTLAKE DRIVE) TO SR-306	2.690	\$14,699,042
BRADLEY	Interstate	I-75	FROM CLEVELAND URBAN BOUNDARY TO BRADLEY-MCMINN COUNTY LINE	2.050	\$26,624,000
BRADLEY	Interstate	I-75	TRUCK CLIMBING LANE SOUTH BOUND AT WHITE OAK MTN.	1.020	\$18,000,000
BRADLEY, HAMILTON, MEIGS	Urban Growth	SR-60	(GEORGETOWN RD. NW)FROM SR-306 TO SR-58 IN HAMILTON COUNTY.	6.270	\$20,000,000
CAMPBELL	Local Bridges	0B001	DOSSETT LANE, BRIDGE OVER CSX R/R AT LM 0.26 IN LA FOLLETTE	0.000	\$2,800,000
CAMPBELL	Local Bridges	2425	OLD HWY. 63 BRIDGE OVER TITUS CREEK	0.010	\$533,000
CAMPBELL	Local Bridges	0A080	OLD STINKING CREEK RD. BRIDGE OVER STINKING CREEK	0.010	\$977,000
CAMPBELL	Local Bridges	0A247	D. W. BAIRD LN. BRIDGE OVER STINKING CREEK	0.010	\$803,000
CAMPBELL	Local Bridges	1278	TOWE STRING RD. BRIDGE OVER PRIVATE ROAD	0.010	\$725,000
CAMPBELL	Local Bridges	1282	DAVIS CREEK RD. BRIDGE OVER DAVIS BRANCH, LM 5.00	0.000	\$565,360
CAMPBELL	Local Bridges	1282	DAVIS CREEK RD. BRIDGE OVER DAVIS BRANCH, LM 5.27	0.000	\$310,282

Data current as of 12/5/2016 4 of 60





County	Program	Route	Project Description	Length (mi.)	Est. Cost to Completion
CAMPBELL	Local Bridges	0A622	NORTH 11TH STREET, BRIDGE OVER CSX RAILROAD IN LAFOLLETTE, LM 0.27	0.000	\$554,386
CAMPBELL	Technology	I-75	ITS EXPANSION AT SR-9/SR-116 (US-25W, EXIT 134) INTERCHANGE	0.100	\$500,000
CAMPBELL	Rural Access	SR-63	(HOWARD BAKER HWY.) FROM SCOTT COUNTY LINE TO I-75 (***) (RE-BUDGETED-ROW)	6.510	\$4,600,000
CAMPBELL	Technology	I-75	IMPLEMENT A FOG AND SEVERE WEATHER DETECTION SYSTEM ON I-75 OVER JELLICO MOUNTAIN	24.980	\$8,890,000
CAMPBELL	Rural Access	SR-63	(GENERAL CARL W. STINER HWY.) FROM LAFOLLETTE URBAN BOUNDARY TO FRONTIER ROAD/WOODSON LANE (RE-BUDGETED- ROW&CONST)	4.820	\$22,680,000
CAMPBELL	Rural Access	SR-63	(GENERAL CARL W. STINER HWY.) FROM FRONTIER ROAD/WOODSON LANE TO CLAIBORNE COUNTY LINE (RE-BUDGETED-ROW&CONST)	5.260	\$18,767,800
CAMPBELL	Technology	I-75	ITS EXPANSION ON I-75 AT SR-63 (HOWARD BAKER RD., EXIT 141) INTERCHANGE	0.100	\$500,000
CAMPBELL	Interstate	I-75	FROM ANDERSON-CAMPBELL COUNTY LINE TO SR-9 (APPALACHIAN HWY.) RT. AND 2425 ROYAL BLUE RD. LT.	4.800	\$62,725,000
CANNON	Local Bridges	0A332	CURTIS GEORGE RD. BRIDGE OVER WILMORE CREEK	0.010	\$430,000
CANNON	Local Bridges	0A021	MARSHALL CREEK RD. BRIDGE OVER MARSHALL CREEK	0.010	\$835,000
CANNON	Local Bridges	0A090	TATE RD. BRIDGE OVER CONNELL CREEK	0.010	\$433,000
CANNON	State Bridges	US-70S (SR-1)	W. MAIN ST. BRIDGE OVER EAST FORK STONES RIVER	0.010	\$4,105,000
CANNON	Local Bridges	1376	MURFREESBORO RD. BRIDGE OVER BRANCH	0.010	\$448,000

Data current as of 12/5/2016 5 of 60



County	Program	Route	Project Description	Length (mi.)	Est. Cost to Completion
CANNON	Local Bridges	0A181	GILLEY HILL RD. BRIDGE OVER BRAWLEYS FORK CREEK	0.010	\$458,000
CANNON	Local Bridges	0A059	BLAIR BRANCH RD. BRIDGE OVER BLAIR CREEK	0.010	\$341,000
CANNON	Local Bridges	0A014	MCALLISTER LN. BRIDGE OVER SANDERS FORK CREEK	0.010	\$377,000
CANNON	Local Bridges	0A184	HOWARD YOUREE RD. BRIDGE OVER DUG BRANCH	0.010	\$137,000
CANNON	Local Bridges	0A141	BULLPEN RD. BRIDGE OVER BULLPEN CREEK	0.010	\$452,000
CANNON	Local Bridges	0A331	POLLY CAMPBELL RD. BRIDGE OVER WILMORE CREEK	0.010	\$416,000
CANNON	Local Bridges	0A316	CASTLE PT. BRIDGE OVER LEACH CREEK	0.010	\$460,000
CANNON	Local Bridges	0A354	FERRELL BRIDGE LN. BRIDGE OVER EAST FORK STONES RIVER	0.010	\$455,000
CANNON	Local Bridges	0A293	JACK BARNES RD. BRIDGE OVER HURRICANE CREEK	0.010	\$418,000
CANNON	Rural Access	US-70S (SR-1)	(W. MAIN ST.) FROM WEST OF WOODBURY TO NEW SR-1 (US-70 S) EAST OF WOODBURY	1.590	\$13,200,000
CARROLL	Local Bridges	0A393	HOLLOW ROCK BRANCH RD. BRIDGE OVER HOLLOW ROCK BRANCH	0.010	\$437,000
CARROLL	State Bridges	SR-436	REEDY CREEK RD. BRIDGE OVER REEDY CREEK	0.010	\$1,043,000
CARROLL	Trade	US-79 (SR-76)	(BROAD ST. N.) FROM WEST OF CUTLIP LANE TO WEST OF SYDNOR/WINSTON RD	5.120	\$14,833,000
CARROLL	Trade	US-79 (SR-76)	(BROAD ST. S.) FROM EAST OF SR-77 TO WEST OF CUTLIP LANE	4.830	\$14,150,000
CARTER	Local Bridges	4833	SOUTHSIDE RD. BRIDGE OVER GAP CREEK	0.010	\$608,000
CARTER	Local Bridges	0A102	BIG SANDY RD. BRIDGE OVER STONEY CREEK	0.010	\$410,000

Data current as of 12/5/2016 6 of 60



County	Program	Route	Project Description	Length (mi.)	Est. Cost to Completion
CARTER	Local Bridges	0A250	REESER RD. BRIDGE OVER BUFFALO CREEK	0.010	\$601,000
CARTER	Local Bridges	0A656	SUGAR HOLLOW RD. BRIDGE OVER DOE RIVER	0.010	\$242,000
CARTER	Local Bridges	0B001	HONEYCUTT ST. BRIDGE OVER DOE RIVER	0.010	\$584,000
CARTER	Local Bridges	0A746	OLD SR-67 BRIDGE OVER LAUREL FORK CREEK	0.010	\$2,402,000
CARTER	Local Bridges	0A767	CROW RD. BRIDGE OVER LAUREL FORK CREEK	0.010	\$256,000
CARTER	Local Bridges	0A869	EARL WILLIAMS RD. BRIDGE OVER STONEY CREEK	0.010	\$445,000
CARTER	Local Bridges	0A972	ESTEP HOLLOW RD. BRIDGE OVER STONEY CREEK	0.010	\$109,000
CARTER	Local Bridges	2680	COVE CREEK RD. BRIDGE OVER DOE RIVER	0.010	\$562,000
CARTER	Local Bridges	0A961	ENSOR GRAVEYARD RD. BRIDGE OVER STONEY CREEK	0.010	\$538,000
CARTER	Local Bridges	0C102	HOPSON RD. BRIDGE OVER LITTLE DOE CREEK	0.010	\$452,000
CARTER	Local Bridges	0A724	STEVENS RD. BRIDGE OVER LITTLE DOE RIVER	0.010	\$728,000
CARTER	Local Bridges	2609	GOV. ALFRED TAYLOR RD. BRIDGE OVER BUFFALO CREEK	0.010	\$619,000
CARTER	Local Bridges	3938	W. G ST. BRIDGE OVER GAP CREEK	0.010	\$806,000
CARTER	Local Bridges	0A634	RAILROAD GRADE RD. BRIDGE OVER BEAR GAGE RD / DOE RIVER	0.010	\$1,268,000
CARTER	State Bridges	SR-362	GAP CREEK RD. BRIDGE OVER GAP CREEK	0.010	\$655,000
CARTER	Local Bridges	1385	SMALLING RD. BRIDGE OVER WATAUGA RIVER	0.010	\$2,767,000
CARTER	Local Bridges	0A752	STOUT HOLLOW RD. BRIDGE OVER LAUREL FORK CREEK	0.010	\$587,000

Data current as of 12/5/2016 7 of 60



County	Program	Route	Project Description	Length (mi.)	Est. Cost to Completion
CARTER	Local Bridges	0A765	DENNIS COVE RD BRIDGE OVER LAUREL FORK CREEK	0.010	\$554,000
CARTER	Local Bridges	0A618	PAUL BLEVINS RD. BRIDGE OVER TIGER CREEK	0.010	\$404,000
CARTER	Local Bridges	0A373	HILLSIDE DR. BRIDGE OVER DOE RIVER	0.010	\$805,000
CARTER	Local Bridges	0A967	BLEVINS HOLLOW RD. BRIDGE OVER STONEY CREEK	0.010	\$698,000
CARTER	Local Bridges	0A642	CRABTREE RD. BRIDGE OVER GEORGE CREEK	0.010	\$479,000
CARTER	Local Bridges	0B085	POWELL RD. BRIDGE OVER HAMPTON CREEK	0.010	\$365,000
CARTER	Local Bridges	0A906	DANNER SUBDIVISION RD. BRIDGE OVER STONEY CREEK	0.010	\$466,000
CARTER	Local Bridges	0A974	ESTEP LOOP BRIDGE OVER STONY CREEK	0.010	\$698,000
CARTER	Rural Access	US-321 (SR- 91)	(W. ELK AVE.) FROM SR-67 (US-321) TO SR-37 (US-19E) (RE-BUDGETED-ROW)	4.060	\$22,156,500
CHEATHAM	Local Bridges	0A226	DRY FORK RD. BRIDGE OVER DRY FORK CREEK	0.010	\$242,000
CHEATHAM	Local Bridges	0A372	S. HARPETH RD. BRIDGE OVER BRUSH CREEK	0.010	\$565,000
CHEATHAM	State Bridges	SR-249	SAMS CREEK RD. BRIDGE OVER DRY CREEK	0.010	\$844,000
CHEATHAM	State Bridges	I-40	I-40 BRIDGE OVER HARPETH RIVER (WB)	0.010	\$5,935,000
CHEATHAM	State Bridges	I-40	I-40 BRIDGE OVER HARPETH RIVER (EB)	0.010	\$5,935,000
CHEATHAM	State Bridges	SR-249	JACKSON FELTS RD. BRIDGE OVER NEW HOPE RD. / I-24	0.010	\$2,599,000
CHEATHAM	Local Bridges	0A235	LITTLE MARROWBONE RD. BRIDGE OVER MARROWBONE CREEK	0.010	\$767,000
CHEATHAM	Local Bridges	0A506	LOST HOLLOW LN. BRIDGE OVER SOUTH HARPETH RIVER	0.010	\$719,000

Data current as of 12/5/2016 8 of 60



County	Program	Route	Project Description	Length (mi.)	Est. Cost to Completion
CHEATHAM	Interstate	I-24	I-24 EXIT 31 RAMP IMPROVEMENTS	1.200	\$3,500,000
CHEATHAM	Interstate	I-24	I-24 TRUCK CLIMBING LANE LM 0.05 - 0.57	1.080	\$6,500,000
CHEATHAM	Rural Access	SR-49	FROM SR-12 TO I-24 (SPOT IMPROVEMENTS - TPR OPTION 4)	6.150	\$30,200,000
CHEATHAM	Interstate	I-40	FROM SR-249 LUYBEN HILLS RD. TO CHEATHAM-DAVIDSON COUNTY LINE.	3.500	\$45,240,000
CHESTER	Local Bridges	1679	TALLEY STORE RD. BRIDGE OVER JACKS CREEK,LM 2.51, LM 2.59 & OVERFLOW LM 2.64	0.000	\$3,510,595
CHESTER	State Bridges	SR-100	SR-100 BRIDGE OVER DRY BRANCH	0.010	\$2,147,000
CHESTER	State Bridges	SR-100	SR-100 BRIDGE OVER S. FK. FORKED DEER RIVER	0.010	\$3,488,000
CHESTER	Local Bridges	0A253	OLD JACKS CREEK RD. BRIDGE OVER JACKS CREEK	0.010	\$137,000
CHESTER	Local Bridges	0A035	SANFORD RD. BRIDGE OVER TURKEY CREEK	0.010	\$815,000
CHESTER	Rural Access	SR-100	(W. MAIN ST.) FROM SR-5 TO CHURCH STREET (OLD US-5) IN HENDERSON	0.290	\$1,620,000
CHESTER, HENDERSON, MCNAIRY	Safety	SR-22	FROM SR-69 IN MILLEDGEVILLE TO SR-100 IN CHESTER (SAFETY IMPROVEMENTS)	8.550	\$1,860,000
CLAIBORNE	State Bridges	SR-33	STATE HWY. 33 BRIDGE OVER SOUTH FORK SYCAMORE CREEK	0.010	\$752,000
CLAIBORNE	Local Bridges	0A497	ACADEMY RD. BRIDGE OVER DAVIS CREEK	0.010	\$517,000
CLAIBORNE	Local Bridges	0A250	BUCKLICK LN. BRIDGE OVER BIG SYCAMORE CREEK	0.010	\$674,000
CLAIBORNE	Local Bridges	0A051	Y HOLLOW RD. BRIDGE OVER CLEAR FORK	0.010	\$533,000
CLAIBORNE	Local Bridges	2503	HOOP CREEK RD. BRIDGE OVER HOOP CREEK	0.010	\$437,000

Data current as of 12/5/2016 9 of 60



County	Program	Route	Project Description	Length (mi.)	Est. Cost to Completion
CLAIBORNE	Safety	US-25E (SR- 32)	(DIXIE HWY) INTERCHANGE AT SR-345	0.170	\$6,250,000
CLAIBORNE	Rural Access	SR-63	FROM WEST OF OLD TOWN CREEK TO SR-32 (US-25E) (***)	6.600	\$12,700,000
CLAIBORNE	Rural Access	SR-63	FROM CAMPBELL COUNTY LINE TO HALL LANE (REBUDGETED-ROW&CONST)	5.210	\$19,380,000
CLAY	Local Bridges	0A210	WET MILL CREEK RD. BRIDGE OVER MILL CREEK	0.010	\$173,000
CLAY	Local Bridges	0A053	JOHN BUTLER RD. BRIDGE OVER PROCTOR BRANCH, LM 0.16	0.000	\$974,869
COCKE	State Bridges	SR-160	HWY. 160 BRIDGE OVER NOLICHUCKY RIVER	0.010	\$1,054,000
COCKE	State Bridges	US-25/70 (SR- 9)	E. BROADWAY BRIDGE OVER PIGEON RIVER	0.010	\$4,847,000
COCKE	Local Bridges	0A277	STERLING RD. BRIDGE OVER TRAIL FORK BIG CREEK	0.010	\$613,000
COCKE	Local Bridges	1326	MORRELL SPRINGS RD. BRIDGE OVER 140	0.010	\$3,064,000
COCKE	Local Bridges	0A276	STOKLEY CEMETERY RD. BRIDGE OVER TRAIL FORK BIG CREEK	0.010	\$473,000
COCKE	Local Bridges	0A238	OLD LONG CREEK RD. BRIDGE OVER LONG CREEK	0.010	\$458,000
COCKE	Local Bridges	0A445	MIDDLE CREEK RD. BRIDGE OVER COSBY CREEK	0.010	\$1,097,000
COCKE	Local Bridges	0A495	OLD SR-35 BRIDGE OVER CLEAR CREEK	0.010	\$569,000
COCKE	Local Bridges	0A909	BRIARTHICKET RD. BRIDGE OVER NOLICHUKY RIVER	0.010	\$2,887,000
COCKE	Local Bridges	0A447	BALL PARK RD. BRIDGE OVER COSBY CREEK	0.010	\$230,000
COCKE	State Bridges	I-40	I-40 BRIDGE OVER GREEN CORNER RD (1321)	0.010	\$1,934,000
COCKE	Local Bridges	0A055	CHEMWOOD DR. BRIDGE OVER SINKING CREEK	0.010	\$1,018,000

Data current as of 12/5/2016 10 of 60



County	Program	Route	Project Description	Length (mi.)	Est. Cost to Completion
COCKE	Local Bridges	0A261	TOMS CREEK RD. BRIDGE OVER TRAIL FORK BIG CREEK	0.010	\$511,000
COCKE	Local Bridges	0A407	CANEY CREEK RD. BRIDGE OVER COSBY CREEK	0.010	\$122,000
COCKE	Local Bridges	2513	BRIARTHICKET RD. BRIDGE OVER KNOB CREEK	0.010	\$488,000
COCKE	Local Bridges	0A408	LIBERTY RD. BRIDGE OVER COSBY CREEK	0.010	\$43,000
COCKE	Local Bridges	2570	OLD STATE HWY. 32 BRIDGE OVER COSBY CREEK	0.010	\$1,492,000
COCKE	Local Bridges	0A136	ST. TIDE HOLLOW RD. BRIDGE OVER CLEAR CREEK	0.010	\$262,000
COCKE	Local Bridges	0A264	SPICEWOOD FLATS RD. BRIDGE OVER TRAIL FORK BIG CREEK	0.010	\$431,000
COCKE	State Bridges	I-40	I-40 BRIDGE OVER SR-9	0.010	\$4,472,000
COCKE	Rural Access	US-321 (SR- 32)	(COSBY HWY.) FROM SR-73 AT COSBY TO WILTON SPRINGS RD. (***) (RE-BUDGETED-ROW)	6.860	\$64,500,000
COCKE	Rural Access	US-321 (SR- 35)	(NEWPORT BYPASS) FROM US-70 (SR-9) TO SAINT TIDE HOLLOW ROAD	6.190	\$43,000,000
COCKE	Interstate	I-40	INTERCHANGE AT O'NEIL ROAD	0.170	\$14,500,000
COCKE	Technology	I-40	ITS RURAL DEPLOYMENT ON I-40 TO STATE LINE	21.930	\$2,000,000
COCKE	Maintenance	I-40	"HARTFORD" WELCOME CENTER RENOVATION	0.390	\$3,000,000
COFFEE	Local Bridges	0A440	DUNCAN RD. BRIDGE OVER PERRY CREEK	0.010	\$386,000
COFFEE	State Bridges	US-41 (SR-2)	HILLSBORO RD. BRIDGE OVER CFW RAILROAD	0.010	\$2,558,000
COFFEE	Local Bridges	0A409	NORTON BRANCH RD. BRIDGE OVER NORTON BRANCH	0.010	\$416,000
COFFEE	State Bridges	SR-127	WINCHESTER HWY. BRIDGE OVER BRADLEY CREEK	0.010	\$3,886,000

Data current as of 12/5/2016 11 of 60



County	Program	Route	Project Description	Length (mi.)	Est. Cost to Completion
COFFEE	Local Bridges	918	WATTENDORF MEMORIAL HWY. BRIDGE OVER A.E.D.C. RD. / I-24	0.010	\$3,733,000
COFFEE	Local Bridges	0B188	CAMP GROUND LN. BRIDGE OVER DUCK RIVER (OSFSP)	0.010	\$2,480,000
COFFEE	Local Bridges	0A049	W. GRUNDY ST. BRIDGE OVER NORTH FORK ROCK CREEK	0.010	\$941,000
COFFEE	Local Bridges	1111	CAT CREEK RD. BRIDGE OVER CRUMPTON CREEK	0.010	\$1,058,000
COFFEE	Rural Access	US-41 (SR-2)	(HILLSBORO HWY.) FROM JOE HICKERSON RD TO ARNOLD CENTER ROAD	2.130	\$20,000,000
COFFEE	Rural Access	SR-55	(WILSON AVE.) FROM FIRST AVE. IN TULLAHOMA TO SR-16 (US-41A) N. OF JACKSON ST.	0.640	\$7,900,000
CROCKETT	Local Bridges	0A191	WARREN RD. BRIDGE OVER BRANCH OF CYPRESS CREEK	0.010	\$455,000
CROCKETT	Local Bridges	0A081	BEAVER RD. BRIDGE OVER BRANCH	0.010	\$352,000
CROCKETT	Local Bridges	0A119	WALTER TAYLOR RD. BRIDGE OVER RICE CREEK	0.010	\$451,000
CROCKETT	Local Bridges	0A170	KENNER RD. BRIDGE OVER BRANCH, LM 0.84	0.000	\$433,634
CROCKETT	Local Bridges	0A078	REYNOLDS RD. BRIDGE OVER POND CREEK	0.010	\$673,000
CROCKETT	Local Bridges	0A308	COUNTY LINE RD. BRIDGE OVER BRANCH, LM 0.27	0.000	\$399,510
CUMBERLAND	State Bridges	US-70N (SR- 24)	WEST AVE. BRIDGE OVER OBED RIVER	0.010	\$2,299,000
CUMBERLAND	Local Bridges	2202	BROWNTOWN RD. BRIDGE OVER POKEPATCH CREEK	0.010	\$283,000
CUMBERLAND	Local Bridges	2289	WIGHTMAN RD. BRIDGE OVER DUNCAN CREEK	0.010	\$556,000
CUMBERLAND	State Bridges	US-70 (SR-1)	SPARTA HWY. BRIDGE OVER OBED RIVER	0.010	\$2,821,000
CUMBERLAND	Rural Access	SR-462	(NORTHWEST CONNECTOR) FROM US-70N (SR-24) TO US-127 (SR-28) IN CROSSVILLE	1.040	\$10,000,000

Data current as of 12/5/2016 12 of 60



County	Program	Route	Project Description	Length (mi.)	Est. Cost to Completion
CUMBERLAND	Trade	US-127 (SR- 28)	FROM NORTH OF I-40 TO NEAR POTATO FARM ROAD	4.810	\$29,200,000
CUMBERLAND	Maintenance	I-40	CUMBERLAND COUNTY REST AREA RENOVATION	0.100	\$3,750,000
CUMBERLAND	Trade	US-127 (SR- 28)	FROM NEAR POTATO FARM ROAD TO NEAR HOLLOW LANE (***)	3.450	\$32,200,000
CUMBERLAND	Trade	US-127 (SR- 28)	FROM NEAR HOLLOW LANE TO NEAR LOWE ROAD (***)	3.040	\$21,600,000
CUMBERLAND	Rural Access	SR-462	(NORTHWEST CONNECTOR) FROM US-127 (SR-28) TO SR-298	1.550	\$13,100,000
CUMBERLAND, FENTRESS	Trade	US-127 (SR- 28)	(S. YORK HWY.) FROM NEAR LOWE ROAD IN CUMBERLAND COUNTY TO NEAR LITTLE ROAD CLARKRANGE	3.210	\$46,600,000
CUMBERLAND, PUTNAM	Technology	I-40	ITS EXPANSION AT ROCKWOOD MOUNTAIN	48.220	\$2,800,000
DAVIDSON	State Bridges	I-40	I-40 BRIDGE OVER I-40 STR 80 / I-40 RAMP	0.010	\$2,020,000
DAVIDSON	State Bridges	I-40	I-40 BRIDGE OVER MILL CREEK	0.010	\$8,167,000
DAVIDSON	State Bridges	US-31E (SR-6)	GALLATIN PK. BRIDGE OVER MANSKER CREEK	0.010	\$3,125,000
DAVIDSON	State Bridges	I-24	I-24 BRIDGE OVER I-24 LL / OLD HICKORY BLV	0.010	\$2,468,000
DAVIDSON	State Bridges	I-24	I-24 BRIDGE OVER I-24 / NORTH FIRST ST	0.010	\$10,559,000
DAVIDSON	State Bridges	US-31A/41A (SR-11)	NOLENSVILLE PK. BRIDGE OVER CSX RAILROAD	0.010	\$2,449,000
DAVIDSON	State Bridges	US-31E (SR-6)	ELLINGTON PKWY. BRIDGE OVER CSX R/R	0.010	\$2,609,000
DAVIDSON	State Bridges	I-40	I-40 BRIDGE OVER NASVILLE & EASTERN RR	0.010	\$2,818,000
DAVIDSON	State Bridges	I-40	I-40 BRIDGE OVER I-40 STR 13/I-65 & I-65 RMP	0.010	\$7,016,000

Data current as of 12/5/2016 13 of 60



County	Program	Route	Project Description	Length (mi.)	Est. Cost to Completion
DAVIDSON	State Bridges	I-24	I-24 BRIDGE OVER I-24 RL / CUMBERLAND RIVER	0.010	\$8,009,000
DAVIDSON	State Bridges	I-24	I-24 BRIDGE OVER I-24 RL / OLD HICKORY BLV	0.010	\$2,468,000
DAVIDSON	State Bridges	I-40	I-40 BRIDGE OVER I-40/SR-11, SR-1, & 2ND AVE S	0.010	\$24,538,000
DAVIDSON	State Bridges	I-40	I-40 BRIDGE OVER I-40 STR 79 / I-65 RAMP	0.010	\$2,215,000
DAVIDSON	State Bridges	I-65	I-65 BRIDGE OVER CUMBERLAND RV & COWAN ST	0.010	\$58,447,000
DAVIDSON	State Bridges	I-40	I-40 BRIDGE OVER BROWNS CREEK	0.010	\$4,408,000
DAVIDSON	State Bridges	I-24	I-24 BRIDGE OVER MILL CREEK	0.010	\$3,767,000
DAVIDSON	State Bridges	I-40	I-40 BRIDGE OVER I-40 STR 5B / I-24	0.010	\$1,586,000
DAVIDSON	State Bridges	US-41A (SR- 112)	CLARKSVILLE PK. BRIDGE OVER WHITE CREEK	0.010	\$2,017,000
DAVIDSON	State Bridges	I-65	I-65 BRIDGE OVER I-65 / ABD. RR.	0.010	\$8,492,000
DAVIDSON	State Bridges	I-24	I-24 BRIDGE OVER SEVEN MILE CREEK	0.010	\$3,599,000
DAVIDSON	State Bridges	US- 431/70/70S (SR-1)	BROADWAY BRIDGE OVER BRDWY /11TH AVE S & CSX RR	0.010	\$5,015,000
DAVIDSON	State Bridges	I-24	I-24 BRIDGE OVER I-24 LL / CUMBERLAND RIVER	0.010	\$8,009,000
DAVIDSON	Urban Growth	US-70 (SR-24)	(CHARLOTTE PIKE) FROM AMERICAN ROAD TO I-40	1.800	\$49,000,000
DAVIDSON	Safety	US-31W (SR- 11)	(DICKERSON PIKE) FROM FANNIN DRIVE TO OLD STONE BRIDGE ROAD TO INCLUDE THE CSX RAILROAD OVERPASS STRUCTURE	0.220	\$8,000,000
DAVIDSON	Urban Growth	US-41A (SR- 112)	(CLARKSVILLE HWY.) FROM SR-12 (ASHLAND CITY HWY.) TO SR-155 (BRILEY PARKWAY)	2.100	\$19,600,000

Data current as of 12/5/2016 14 of 60



County	Program	Route	Project Description	Length (mi.)	Est. Cost to Completion
DAVIDSON	Interstate	I-24	INTERCHANGE MODIFICATION AT HICKORY HOLLOW PARKWAY	1.030	\$25,700,000
DAVIDSON	Urban Growth	US-70 (SR-24)	(CHARLOTTE PIKE) FROM I-40 TO OLD HICKORY BLVD.	1.690	\$25,000,000
DAVIDSON	Interstate	I-40	FROM MCCRORY LANE (EXIT 192) TO JUST WEST OF SR-1/US-70S (EXIT 196)	3.760	\$41,652,543
DAVIDSON	Interstate	I-40	SR-255 (DONELSON PIKE) RELOCATION FROM TAXIWAY BRIDGES OVER EXISTING DONELSON PIKE TO I-40	0.790	\$57,500,000
DAVIDSON	Interstate	I-24	I-24 RAMP IMPROVEMENTS EXITS 35, 40, 57, 59, AND 60	5.560	\$25,300,000
DAVIDSON	Interstate	I-440	I-440 PAVEMENT REPLACEMENT AND SAFETY IMPROVEMENTS	7.640	\$50,000,000
DAVIDSON	Interstate	I-24	I-24 AT HARDING PLACE INTERCHANGE RE- CONFIGURATION	0.710	\$13,200,000
DAVIDSON	Interstate	I-24	FROM I-65 TO OLD HICKORY BLVD. (SR-45), EXIT 40 - EXIT 44	4.330	\$72,346,176
DAVIDSON	Urban Growth	US-31A/41A (SR-11)	(NOLENSVILLE PIKE) FROM NORTH OF MILL CREEK TO NEAR SR-254 (OLD HICKORY BOULEVARD)	2.400	\$32,300,000
DAVIDSON	Interstate	I-24	(DOWNTOWN LOOP) I-24, INCLUDING SOUTH OF FERN TO TRINITY LANE	0.740	\$15,200,000
DAVIDSON	Urban Growth	US-70 (SR-24)	(CHARLOTTE PIKE) FROM WHITE BRIDGE ROAD TO AMERICAN ROAD	0.940	\$20,100,000
DAVIDSON, DICKSON, CHEATHAM, WILLIAMSON, WILSON	Technology	I-40	ITS EXPANSION FROM US-70S (EXIT 196) TO I-840, AND FROM SR-255 (DONELSON PIKE, EXIT 216) TO US-70 (EXIT 239).	46.410	\$4,000,000
DAVIDSON, RUTHERFORD	Interstate	I-24	I-24 CONGESTION REDUCTION FROM I-40 IN DAVIDSON COUNTY TO I-840 IN RUTHERFORD COUNTY	23.230	\$400,000,000

Data current as of 12/5/2016 15 of 60



County	Program	Route	Project Description	Length (mi.)	Est. Cost to Completion
DAVIDSON, SUMNER, ROBERTSON	Interstate	I-65	FROM NASHVILLE TO KY STATE LINE	51.540	\$397,400,000
DECATUR	Local Bridges	0A327	DOE CREEK RD. BRIDGE OVER EAST PRONG DOE CREEK	0.010	\$341,000
DEKALB	Local Bridges	0A330	OLD DRY CREEK RD. BRIDGE OVER DRY CREEK	0.010	\$1,052,000
DEKALB	Local Bridges	0A095	HOLMES CREEK RD. BRIDGE OVER FALL CREEK	0.010	\$719,000
DEKALB, WILSON	Rural Access	US-70 (SR-26)	(NASHVILLE HWY.) FROM WEST OF WILSON COUNTY LINE TO NEAR SR-96 IN DEKALB COUNTY (***)	6.250	\$15,200,000
DICKSON	Local Bridges	0A177	OLD HWY. 47 BRIDGE OVER TOWN BRANCH	0.010	\$370,000
DICKSON	Local Bridges	1854	E. PINEY RD. BRIDGE OVER EAST FORK PINEY RIVER	0.010	\$727,000
DICKSON	State Bridges	SR-46	YELLOW CREEK RD. BRIDGE OVER BRANCH LM 15.74	0.010	\$808,000
DICKSON	State Bridges	SR-46	YELLOW CREEK RD. BRIDGE OVER BRANCH LM 15.59	0.010	\$820,000
DICKSON	Maintenance	I-40	DICKSON REST AREA RENOVATION	0.520	\$3,750,000
DICKSON	Rural Access	I-840	FROM I-40 TO SR-96	1.520	\$30,000,000
DYER	Local Bridges	0A282	PACE RD. BRIDGE OVER MULHERIN CREEK	0.010	\$463,000
DYER	Local Bridges	1502	DR. HALL RD. BRIDGE OVER BRANCH	0.010	\$98,000
DYER	Local Bridges	0A264	HARTSFIELD RD. BRIDGE OVER BRANCH	0.010	\$740,000
DYER	Local Bridges	0A333	BLANKENSHIP RD. BRIDGE OVER MULHERIN CREEK	0.010	\$245,000
DYER	Local Bridges	0A616	LOVEJOY RD. BRIDGE OVER DRAINAGE DITCH	0.010	\$482,000

Data current as of 12/5/2016 16 of 60



County	Program	Route	Project Description	Length (mi.)	Est. Cost to Completion
DYER	Local Bridges	0A498	MEADOW RD. BRIDGE OVER BRANCH	0.010	\$391,000
DYER	Local Bridges	0A230	MCGEE RD. BRIDGE OVER SLOUGH	0.010	\$554,000
DYER	Local Bridges	0A208	SPENCE SPUR RD. BRIDGE OVER DRAINAGE DITCH	0.010	\$766,000
DYER	Local Bridges	1495	UNIONVILLE RD. BRIDGE OVER OVERFLOW	0.010	\$1,450,000
DYER	State Bridges	SR-211	S. MAIN AVE. BRIDGE OVER OVERFLOW	0.010	\$2,854,000
DYER	State Bridges	SR-211	S. MAIN AVE. BRIDGE OVER N. FORK FORKED DEER RIVER	0.010	\$4,555,000
DYER	Local Bridges	0A493	EARL CARTER RD. BRIDGE OVER MCBRIDE CREEK	0.010	\$406,000
DYER	Maintenance	I-155	"DYERSBURG" WELCOME CENTER RENOVATION	0.560	\$3,000,000
DYER	Rural Access	SR-211	(W. MAIN ST.) FROM US-412 IN DYERSBURG TO SR-77 IN NEWBERN	6.330	\$21,220,000
DYER	Rural Access	SR-104	FROM US-412 (SR-20) IN DYERSBURG TO EAST OF DON HURLEY ROAD	3.810	\$6,900,000
DYER	Rural Access	SR-104	FROM EAST OF DON HURLEY ROAD TO OLD SR-104 NEAR THE GIBSON COUNTY LINE	4.480	\$8,500,000
FAYETTE	Local Bridges	0A149	BUFORD ELLINGTON RD. BRIDGE OVER NORTH FORK CREEK	0.010	\$1,537,000
FAYETTE	Local Bridges	0A208	CHAPEL RD. BRIDGE OVER OVERFLOW	0.010	\$211,000
FAYETTE	Local Bridges	1553	OLD JACKSON RD. BRIDGE OVER BEAR CREEK	0.010	\$1,300,000
FAYETTE	Local Bridges	0A232	JOHNSON DR. BRIDGE OVER HURRICANE CREEK	0.010	\$139,000
FAYETTE	State Bridges	SR-193	MACON RD. BRIDGE OVER BRANCH	0.010	\$565,000
FAYETTE	Local Bridges	1454	RALEIGH-LA GRANGE RD. EAS BRIDGE OVER BRANCH	0.010	\$877,000

Data current as of 12/5/2016 17 of 60



County	Program	Route	Project Description	Length (mi.)	Est. Cost to Completion
FAYETTE	Local Bridges	1540	YAGER DR. BRIDGE OVER BRANCH	0.010	\$1,541,000
FAYETTE	Local Bridges	1442	LA GRANGE RD. BRIDGE OVER WOLF RIVER OVERFLOW	0.010	\$740,000
FAYETTE	Local Bridges	0A070	TOMLIN RD. BRIDGE OVER TREADVILLE CREEK	0.010	\$577,000
FAYETTE	Local Bridges	0A257	MEBANE RD. BRIDGE OVER DRAINAGE DITCH	0.010	\$245,000
FAYETTE	Local Bridges	1442	LA GRANGE RD. BRIDGE OVER BRANCH	0.010	\$1,106,000
FAYETTE	Local Bridges	1474	THORPE DR. BRIDGE OVER BRANCH	0.010	\$124,000
FAYETTE	Local Bridges	0A119	BAILEY MORRISON DR. BRIDGE OVER GREGG CREEK	0.010	\$781,000
FAYETTE	Local Bridges	0A091	OLD JACKSON RD. BRIDGE OVER LITTLE CREEK	0.010	\$356,000
FAYETTE	Local Bridges	0A136	NEWCASTLE DR. BRIDGE OVER BRANCH OF MORROW CREEK	0.010	\$251,000
FAYETTE	Local Bridges	0A235	KNOX RD. BRIDGE OVER BRANCH	0.010	\$544,000
FAYETTE	Local Bridges	0A127	FINNIE DR. BRIDGE OVER BRANCH	0.010	\$809,000
FAYETTE	Local Bridges	840	OLD JACKSON RD. BRIDGE OVER BIG MUDDY CREEK	0.010	\$412,000
FAYETTE	Local Bridges	0A043	OLD FIFTY NINE DR. BRIDGE OVER BRANCH	0.010	\$217,000
FAYETTE	Local Bridges	0A094	CALDWELL DR. BRIDGE OVER LONDON CREEK	0.010	\$490,000
FAYETTE	Local Bridges	0A129	SARDIS DR. BRIDGE OVER BRANCH N. FK. WOLF RIVER	0.010	\$1,180,000
FAYETTE	Local Bridges	2706	MCKINSTRY RD. BRIDGE OVER OVERFLOW	0.010	\$242,000
FAYETTE	Local Bridges	0A204	HAYES RD. BRIDGE OVER SANDY CREEK	0.010	\$118,000

Data current as of 12/5/2016 18 of 60



County	Program	Route	Project Description	Length (mi.)	Est. Cost to Completion
FAYETTE	Rural Access	SR-460	(SOMERVILLE BELTWAY) FROM US-64 (SR-15) WEST OF SOMERVILLE TO US-64 (SR-15) EAST OF SOMERVILLE	4.970	\$55,600,000
FENTRESS	Local Bridges	0A073	ROTTEN FORK ROAD, BRIDGE OVER ROTTEN FORK WOLF RIVER, LM 0.14	0.000	\$389,130
FENTRESS	Local Bridges	0A063	WOLF RIVER LOOP BRIDGE OVER ROTTEN FORK WOLF RIVER	0.010	\$728,000
FENTRESS	Local Bridges	0A196	GLEN OBEY RD. BRIDGE OVER ROCK CASTLE CREEK	0.010	\$209,000
FENTRESS	Local Bridges	2316	LITTLE CRAB RD. BRIDGE OVER LITTLE CRAB CREEK	0.010	\$587,000
FENTRESS	Local Bridges	0A302	VINES RIDGE ROAD, BRIDGE OVER BIG LAUREL CREEK, LM 1.06	0.000	\$600,729
FENTRESS	Local Bridges	0A198	GWINN BRANCH RD. BRIDGE OVER ROCK CASTLE CREEK	0.010	\$443,000
FENTRESS	State Bridges	SR-85	WILDER RD. BRIDGE OVER EAST FORK OBEY RIVER	0.010	\$3,025,000
FENTRESS	Trade	US-127 (SR- 28)	(S. YORK HWY.) FROM LITTLE ROAD IN CLARKRANGE TO NEAR KILBY ROAD	3.110	\$19,800,000
FENTRESS, PICKETT	Safety	US-127 (SR- 28)	(S. YORK HWY.) FROM NORTH OF JAMESTOWN TO SR-111 (SPOT IMPROVEMENTS)	19.210	\$10,000,000
FRANKLIN	Local Bridges	0A406	OLD DECHERD RD. BRIDGE OVER WAGNER CREEK	0.010	\$1,291,000
GIBSON	Local Bridges	1585	SALEM CHURCH RD. BRIDGE OVER OVERFLOW	0.010	\$544,000
GIBSON	Local Bridges	0A161	BOHAM RD. BRIDGE OVER BR RUTHERFORD FORK OBION	0.010	\$245,000
GIBSON	Local Bridges	0A364	POWELL RD. BRIDGE OVER DITCH	0.010	\$362,000
GIBSON	Local Bridges	0A215	SHANKLIN RD. BRIDGE OVER CAMP CREEK	0.010	\$560,000

Data current as of 12/5/2016 19 of 60




County	Program	Route	Project Description	Length (mi.)	Est. Cost to Completion
GIBSON	Local Bridges	0B112	SALEM STREET, BRIDGE OVER ROE CREEK LM 0.68 IN MILAN	0.000	\$1,388,000
GIBSON	Local Bridges	0A738	ESQUIRE HUNT RD. BRIDGE OVER BRANCH OF BARNETT BRANCH	0.010	\$448,000
GIBSON	Local Bridges	0A978	GUMWOODS RD. BRIDGE OVER BRANCH	0.010	\$437,000
GIBSON	Local Bridges	860	CONCORD-CADES RD. BRIDGE OVER MAYS CREEK	0.010	\$562,000
GIBSON	Local Bridges	1592	OLD TRENTON-EATON RD. BRIDGE OVER BRANCH BUCK CREEK	0.010	\$544,000
GIBSON	Local Bridges	0A982	GUMWOODS RD. BRIDGE OVER BRANCH	0.010	\$479,000
GIBSON	Local Bridges	1401	KEELEY MILL RD. BRIDGE OVER OVERFLOW	0.010	\$391,000
GIBSON	Local Bridges	0A715	PAUL PRICE RD. BRIDGE OVER WALLSMITH BRANCH	0.010	\$382,000
GIBSON	Local Bridges	0A076	CONOVER NEEDHAM RD. BRIDGE OVER EDMUNDSON CREEK	0.010	\$163,000
GIBSON	Local Bridges	1594	OLD DYERSBURG RD. BRIDGE OVER DRAINAGE DITCH	0.010	\$551,000
GIBSON	Local Bridges	0A725	CASEY RD. BRIDGE OVER PARKER BRANCH	0.010	\$245,000
GIBSON	Local Bridges	0A224	SKIFF BARTON RD. BRIDGE OVER BRANCH OF CAMP CREEK	0.010	\$404,000
GIBSON	Local Bridges	0A745	MAG DUFFY RD. BRIDGE OVER DUFFY BRANCH	0.010	\$428,000
GIBSON	Local Bridges	0A211	NEE RD. BRIDGE OVER COW CREEK	0.010	\$167,000
GIBSON	Local Bridges	0A982	GUMWOODS RD. BRIDGE OVER BRANCH	0.010	\$544,000
GIBSON	Local Bridges	0B011	NORTHERNS CHAPEL RD. BRIDGE OVER BRANCH	0.010	\$245,000
GIBSON	Local Bridges	0A029	HAPPY HOLLOW RD. BRIDGE OVER YORK BRANCH	0.010	\$461,000

Data current as of 12/5/2016 20 of 60



County	Program	Route	Project Description	Length (mi.)	Est. Cost to Completion
GIBSON	Local Bridges	0B009	HICKS ST. EXT. BRIDGE OVER BR RUTHERFORD FK OBION R	0.010	\$548,000
GIBSON	Local Bridges	1596	NEW BETHLEHEM RD. BRIDGE OVER BRANCH	0.010	\$1,013,000
GIBSON	Local Bridges	0A254	WILDCAT LANE RD. BRIDGE OVER LOCUST GROVE CREEK	0.010	\$445,000
GIBSON	Local Bridges	0A044	ESQUIRE GREEN RD. BRIDGE OVER DRAINAGE DITCH - COW CR.	0.010	\$92,000
GIBSON	Local Bridges	0A349	THETFORD RD. BRIDGE OVER BRANCH OF RUTHERFORD FK.	0.010	\$347,000
GIBSON	Local Bridges	0A380	E. AIRPORT RD. BRIDGE OVER BR N FORK FORKED DEER	0.010	\$245,000
GIBSON	Local Bridges	0A323	IDLEWILD-HOLLY LEAF RD. BRIDGE OVER BR OF THOMPSON CREEK	0.010	\$700,000
GIBSON	Local Bridges	0A159	ROBERT R. THORNTON RD. BRIDGE OVER OWEN BRANCH	0.010	\$245,000
GIBSON	Local Bridges	0A925	DAISY DONALDSON RD. BRIDGE OVER BRANCH	0.010	\$365,000
GIBSON	Local Bridges	0A960	QUINCY BUTLER RD. BRIDGE OVER BR MID FK FORKED DEER	0.010	\$341,000
GIBSON	Local Bridges	0B010	OLD RUTHERFORD-KENTON RD. BRIDGE OVER BR RUTHERFORD FORK OBION	0.010	\$44,000
GIBSON	Local Bridges	0A077	SAW MILL LN. BRIDGE OVER EDMUNDSON CREEK	0.010	\$370,000
GIBSON	Local Bridges	0A376	OLD SR-104 BRIDGE OVER OVERFLOW	0.010	\$526,000
GIBSON	Local Bridges	0A994	BLUFF RD. BRIDGE OVER BRANCH	0.010	\$476,000
GIBSON	Local Bridges	0A199	OLD DYER-YORKVILLE RD. BRIDGE OVER SAND CREEK	0.010	\$740,000
GIBSON	Local Bridges	0A262	PEAVINE RD. BRIDGE OVER OVERFLOW	0.010	\$499,000

Data current as of 12/5/2016 21 of 60



County	Program	Route	Project Description	Length (mi.)	Est. Cost to Completion
GIBSON, CARROLL	Trade	US-79 (SR-76)	(E. MAIN ST.) FROM WEST OF CADES-ATWOOD ROAD TO EAST OF SR-77	3.840	\$15,000,000
GIBSON, DYER	Rural Access	SR-104	(DYERSBURG HWY.) FROM OLD SR-104 TO WEST OF SR-188 (***)	4.930	\$12,700,000
GILES	State Bridges	US-31 (SR-7)	COLUMBIA HWY. BRIDGE OVER CSX RAILROAD	0.010	\$2,410,000
GILES	Local Bridges	0A068	WATERS SMITH RD. BRIDGE OVER BIG CREEK	0.010	\$275,000
GILES	State Bridges	SR-166	WALES RD. BRIDGE OVER RICHLAND CREEK	0.010	\$5,908,000
GILES	Local Bridges	0A296	TUNNEL RD. BRIDGE OVER CSX R/R	0.010	\$823,000
GILES	Local Bridges	0A501	FRANKEWING RD. BRIDGE OVER BRADSHAW CREEK	0.010	\$1,696,000
GILES	State Bridges	US-31 (SR-7)	COLUMBIA HWY. BRIDGE OVER RICHLAND CREEK	0.010	\$2,410,000
GILES	Local Bridges	0A382	BOOTH CHAPEL RD. BRIDGE OVER HUSLEY CREEK	0.010	\$242,000
GILES	Local Bridges	1900	TARPLEY SHOP RD. BRIDGE OVER BUNKER HILL RD / I-65	0.010	\$2,140,000
GILES	Local Bridges	0A177	NEWMAN RD. BRIDGE OVER INDIAN CREEK	0.010	\$311,000
GILES	State Bridges	US-31A (SR- 11)	LEWISBURG HWY. BRIDGE OVER PIGEON ROOST CREEK	0.010	\$1,558,000
GILES	Safety	SR-7	(MAIN ST.), FROM UNION HILL RD. TO MORROW RD. IN ARDMORE	0.900	\$1,500,000
GRAINGER	Local Bridges	0A365	BLUFF RD. BRIDGE OVER RICHLAND CREEK	0.010	\$445,000
GRAINGER	State Bridges	SR-131	STATE HWY. 131 BRIDGE OVER WILLIAMS CREEK	0.010	\$553,000
GRAINGER	Local Bridges	0A026	HOGSKIN RD. BRIDGE OVER HOGSKIN CREEK	0.010	\$584,000
GRAINGER	Local Bridges	0A408	MILLIGAN LN. BRIDGE OVER RICHLAND CREEK	0.010	\$703,000

Data current as of 12/5/2016 22 of 60





County	Program	Route	Project Description	Length (mi.)	Est. Cost to Completion
GRAINGER	Local Bridges	2534	LITTLE VALLEY RD. BRIDGE OVER RICHLAND CREEK	0.010	\$824,000
GRAINGER	Local Bridges	2540	CHERRY ST. BRIDGE OVER BRANCH	0.010	\$265,000
GRAINGER	State Bridges	US-11W (SR- 1)	US-11W BRIDGE OVER SHIELDS CREEK	0.010	\$3,131,000
GRAINGER	Local Bridges	2544	LIBERTY HILL RD. BRIDGE OVER WILLIAMS BRANCH	0.010	\$518,000
GRAINGER	Rural Access	US-11W (SR- 1)	FROM WEST OF HELTON ROAD TO BEAN STATION (***)	4.810	\$27,300,000
GRAINGER	Safety	US-25E (SR- 32)	(DIXIE HWY.) OFF-SETTING INTERSECTION AT SR-131	0.100	\$2,500,000
GRAINGER	Rural Access	US-11W (SR- 1)	FROM RUTLEDGE TO WEST OF HELTON ROAD (***)	5.600	\$25,500,000
GREENE	Local Bridges	US-321 (SR- 35)	NEWPORT HWY. BRIDGE OVER NOLICHUCKY RIVER	0.010	\$9,731,000
GREENE	Local Bridges	0A682	PAINT MOUNTAIN RD. BRIDGE OVER LOWER PAINT CREEK	0.010	\$169,000
GREENE	Local Bridges	1346	BLUE SPRINGS PKWY. BRIDGE OVER LICK CREEK	0.010	\$2,857,000
GREENE	Local Bridges	0A759	LINKS MILL RD. BRIDGE OVER RICHLAND CREEK	0.010	\$589,000
GREENE	Local Bridges	3863	E. CHURCH ST. BRIDGE OVER BRANCH	0.010	\$758,000
GREENE	Maintenance	I-81	GREENE COUNTY REST AREA RENOVATION	0.470	\$3,750,000
GREENE	Rural Access	US-321 (SR- 35)	(NEWPORT HWY.) FROM SR-349 (WARRENSBURG RD.) NEAR PATES LANE TO SR-34 (US-11E) (***) (RE-BUDGETED-ROW)	3.650	\$32,000,000
GREENE	Rural Access	US-11E (SR- 34)	(GREENEVILLE BYPASS) FROM US-11E, WEST OF GREENEVILLE TO US-11E, EAST OF GREENEVILLE (***)	10.480	\$166,200,000

Data current as of 12/5/2016 23 of 60





County	Program	Route	Project Description	Length (mi.)	Est. Cost to Completion
GREENE	Rural Access	US-321 (SR- 35)	(NEWPORT HWY.) FROM NORTH OF COCKE COUNTY LINE TO NORTH OF NOLICHUCKY RIVER (BRIGHT HOPE ROAD) (***)	3.830	\$23,500,000
GREENE	Rural Access	US-321 (SR- 35)	(NEWPORT HWY.) FROM NORTH OF NOLICHUCKY RIVER NEAR BRIGHT HOPE RD. TO SOUTH OF SR- 349 (WARRENSBURG RD.) NEAR PATE LANE (***) (RE-BUDGETED-ROW)	4.760	\$34,800,000
GRUNDY	Local Bridges	0A430	STELLA SCRUGGS RD. BRIDGE OVER PEPPER HOLLOW BRANCH	0.010	\$451,000
GRUNDY	Rural Access	SR-50	(PELHAM RD.) FROM MM 8.0 ,7.5 MILES EAST OF I- 24 (EXIT 127), TO MM 11.0	3.070	\$2,250,000
HAMBLEN	Local Bridges	0A251	BRITT LN. RD. BRIDGE OVER SPRING BRANCH	0.010	\$146,000
HAMBLEN	State Bridges	SR-160	ENKA HWY. BRIDGE OVER OVERFLOW	0.010	\$4,315,000
HAMBLEN	Local Bridges	0A314	BRIGHTS PK. BRIDGE OVER SPRING CREEK	0.010	\$446,000
HAMBLEN	Urban Growth	US-11E (SR- 34)	(E. ANDREW JOHNSON HWY.) FROM US-25E (SR-32) IN MORRISTOWN TO NEAR E. MORRIS BLVD	3.770	\$25,800,000
HAMBLEN	Urban Growth	US-11E (SR- 34)	(E. ANDREW JOHNSON HWY.) FROM WEST OF OLD STAGECOACH ROAD IN RUSSELLVILLE TO STEADMAN ROAD (***)	3.490	\$14,800,000
HAMBLEN	Rural Access	US-11E (SR- 34)	(E. ANDREW JOHNSON HWY.) FROM NEAR E. MORRIS BLVD. TO WEST OF OLD STAGECOACH ROAD IN RUSSELLVILLE (***)	1.560	\$11,100,000
HAMBLEN, HAWKINS	Rural Access	US-11E (SR- 34)	(ANDREW JOHNSON HWY.) FROM STEADMAN RD TO I-81	5.680	\$33,120,000
HAMILTON	State Bridges	I-24	I-24 BRIDGE OVER I-24/I-24RP TO CENTRAL AVE	0.010	\$4,660,000
HAMILTON	State Bridges	I-24	I-24 BRIDGE OVER SOU RWY (ABANDONED)	0.010	\$2,987,000
HAMILTON	State Bridges	I-24	I-24 BRIDGE OVER SR-27 (ROSSVILLE BLVD.)	0.010	\$6,277,000

Data current as of 12/5/2016 24 of 60



TN	<b>TDOT</b> Department of Transportation
	County

County	Program	Route	Project Description	Length (mi.)	Est. Cost to Completion
HAMILTON	State Bridges	I-24	I-24 BRIDGE OVER I-24 EB / SR-2 BROAD ST	0.010	\$4,213,000
HAMILTON	State Bridges	SR-17	BONNY OAKS DR. BRIDGE OVER CHICKAMAUGA CREEK	0.010	\$5,125,000
HAMILTON	State Bridges	I-24	I-24 BRIDGE OVER GERMANTOWN RD (FAU 3577)	0.010	\$3,247,000
HAMILTON	State Bridges	SR-320	E. BRAINERD RD. BRIDGE OVER CSX R/R	0.010	\$2,228,000
HAMILTON	State Bridges	I-24	I-24 BRIDGE OVER I-24 EB & WB / A643 WILLIAMS	0.010	\$3,005,000
HAMILTON	Interstate	I-24	FROM I-59 TO US-27	10.030	\$171,557,785
HAMILTON	Trade	SR-317	FROM SR-321(OOLTEWAH-RINGGOLD ROAD) TO NEAR LAYTON LANE	3.040	\$18,900,000
HAMILTON	Urban Growth	SR-320	FROM EAST OF BEL-AIR ROAD TO SR-321 (OOLTEWAH-RINGGOLD ROAD).	1.520	\$19,278,000
HAMILTON	Trade	SR-317	(BONNY OAKS DRIVE), FROM SR-17 TO INDUSTRY DRIVE	0.570	\$6,700,000
HAMILTON	Interstate	I-75	INTERCHANGE MODIFICATION AT I-24	0.400	\$65,000,000
HAMILTON	Urban Growth	SR-321	FROM SR-317 (APISON PIKE) TO SR-320 (EAST BRAINERD ROAD)	4.470	\$56,700,000
HAMILTON	Trade	US-127 (SR-8)	FROM SR-27 SUCK CREEK RD TO NORTH OF PALISADES DRIVE (MOUNTAIN ROAD)	3.060	\$5,500,000
HAMILTON	Interstate	I-75	INTERCHANGE MODIFICATION AT HAMILTON PLACE MALL	0.420	\$40,000,000
HAMILTON	Interstate	I-24	INTERCHANGE MODIFICATION OF I-24 AND SR-2 (BROAD ST.) / SR-58 (MARKET ST.)	0.870	\$37,000,000
HAMILTON	Trade	SR-317	(BONNY OAKS DRIVE), FROM ADAMSON CIRCLE TO WEST OF BONNYSHIRE DRIVE	1.160	\$20,700,000
HAMILTON	Trade	SR-317	FROM NEAR LAYTON LANE TO EAST BRAINERD ROAD IN CHATTANOOGA	1.050	\$9,200,000

Data current as of 12/5/2016 25 of 60



TN	TDOT Department of
	Transportation

County	Program	Route	Project Description	Length (mi.)	Est. Cost to Completion
HAMILTON	Trade	SR-317	(BONNY OAKS DRIVE) FROM INDUSTRY DRIVE TO ADAMSON CIRCLE	0.790	\$8,300,000
HAMILTON	Trade	SR-317	(BONNY OAKS DRIVE), FROM BONNYSHIRE DRIVE TO I-75	1.870	\$21,200,000
HAMILTON, BRADLEY	Interstate	I-75	FROM NORTH OF US 64 TO US-74	8.840	\$95,065,854
HANCOCK	State Bridges	SR-33	MAIN ST. BRIDGE OVER GREASY ROCK CREEK	0.010	\$601,000
HARDEMAN	Local Bridges	865	SAIN RD. BRIDGE OVER SPRING CREEK	0.010	\$6,538,000
HARDEMAN	Local Bridges	0A191	NEWSTEAD DR. BRIDGE OVER BRANCH	0.010	\$475,000
HARDEMAN	Local Bridges	0A338	HOWELL RD. BRIDGE OVER WADE CREEK	0.010	\$245,000
HARDEMAN	State Bridges	SR-100	HWY. 100 BRIDGE OVER BRANCH	0.010	\$313,000
HARDEMAN	Local Bridges	0A230	KENNEDY RD. BRIDGE OVER BRANCH, LM 2.59	0.000	\$661,079
HARDEMAN	Local Bridges	2320	OLD HWY. 64 BRIDGE OVER BRANCH	0.010	\$205,000
HARDEMAN	State Bridges	SR-125	SILERTON RD. BRIDGE OVER BRANCH	0.010	\$281,000
HARDEMAN	State Bridges	US-64 (SR-15)	US-64 BRIDGE OVER OVERFLOW	0.010	\$4,696,000
HARDEMAN	Local Bridges	869	POWELL CHAPEL RD. BRIDGE OVER HATCHIE RIVER, LM 7.92	0.000	\$4,823,963
HARDEMAN	State Bridges	US-64 (SR-15)	US-64 BRIDGE OVER SPRING CREEK	0.010	\$5,300,000
HARDEMAN	Rural Access	SR-458	(BOLIVAR BYPASS) FROM EAST OF SR-18 TO WEST OF OLD MIDDLETON ROAD (***)	2.960	\$21,300,000
HARDEMAN	Rural Access	SR-458	(BOLIVAR BYPASS) FROM US-64 (SR-15) WEST OF BOLIVAR TO EAST OF SR-18 (***)	2.240	\$21,300,000
HARDEMAN, MADISON	Trade	SR-18	FROM SR-100 IN HARDEMAN COUNTY TO NORTH OF MEDON/MALESUS ROAD	7.820	\$77,160,000

26 of 60 Data current as of 12/5/2016



County	Program	Route	Project Description	Length (mi.)	Est. Cost to Completion
HARDIN	Local Bridges	1723	BURNT CHURCH RD. BRIDGE OVER LITTLE TURKEY CREEK	0.010	\$308,000
HARDIN	Local Bridges	0A048	MARSHALL DR. BRIDGE OVER CHALK CREEK	0.010	\$428,000
HARDIN	Local Bridges	0A098	LEBANON LOOP BRIDGE OVER FLATS CREEK	0.010	\$281,000
HARDIN	State Bridges	SR-128	HWY. 128 BRIDGE OVER TENN. RIVER (PICKWICK DAM)	0.010	\$12,000,000
HARDIN	Local Bridges	1754	FELLOWSHIP RD. BRIDGE OVER MIDDLETON CREEK	0.010	\$191,000
HARDIN	Local Bridges	5561	CAMPBELL OLD MILL RD. BRIDGE OVER CHAMBERS CREEK	0.010	\$740,000
HARDIN	Local Bridges	0A081	HURRICANE DR. BRIDGE OVER DRAINAGE DITCH	0.010	\$565,000
HARDIN	Local Bridges	0A308	NICHOLS DR. BRIDGE OVER HORSE CREEK	0.010	\$596,000
HARDIN	Local Bridges	2702	BIG IVY RD. BRIDGE OVER WHITES CREEK	0.010	\$307,000
HARDIN	Local Bridges	0A286	HATLEY LOOP BRIDGE OVER HATLEY CREEK	0.010	\$373,000
HARDIN	Local Bridges	0A232	IRVIN RD. BRIDGE OVER CHOATE CREEK	0.010	\$530,000
HARDIN	Local Bridges	0A292	FIRST PITTSBURG DR. BRIDGE OVER MUD CREEK	0.010	\$356,000
HARDIN	Rural Access	SR-128	FROM SR-226 (AIRPORT ROAD) TO SOUTH OF ONE STOP DRIVE (***)	2.160	\$11,107,000
HARDIN	Rural Access	SR-128	FROM PYBURN RD. TO SR-226 (AIRPORT RD.) (***)	3.430	\$3,500,000
HAWKINS	Local Bridges	0A682	BROWN RD. BRIDGE OVER BEECH CREEK	0.010	\$452,000
HAWKINS	State Bridges	US-11W (SR- 1)	W. STONE DR. BRIDGE OVER NORTH FORK HOLSTON RIVER LM 41.30 (LL)	0.010	\$2,947,000
HAWKINS	State Bridges	SR-70	HWY. 70 BRIDGE OVER SOUTHERN RAILWAY	0.010	\$1,082,000

Data current as of 12/5/2016 27 of 60



County	Program	Route	Project Description	Length (mi.)	Est. Cost to Completion
HAWKINS	State Bridges	SR-70	HWY. 70 BRIDGE OVER CANEY CREEK	0.010	\$598,000
HAWKINS	Local Bridges	0A352	AFG RD. BRIDGE OVER SOUTHERN RAILWAY	0.010	\$2,170,000
HAWKINS	Local Bridges	0A005	OLD HWY. 11 W. BRIDGE OVER CLOUD CREEK	0.010	\$272,000
HAWKINS	State Bridges	US-11W (SR- 1)	W. STONE DR. BRIDGE OVER NORTH FORK HOLSTON RIVER LM 41.30 (RL)	0.010	\$1,745,000
HAWKINS	State Bridges	SR-31	SR-31 BRIDGE OVER POOR VALLEY CREEK	0.010	\$2,243,000
HAWKINS	Local Bridges	0A922	S. ARMSTRONG RD. BRIDGE OVER CROCKETT CREEK	0.010	\$134,000
HAWKINS	State Bridges	SR-346	E. MAIN ST. BRIDGE OVER SURGOINSVILLE CREEK	0.010	\$353,000
HAWKINS	Local Bridges	0A765	WALKERS CHURCH RD. BRIDGE OVER ROBERTSON CREEK	0.010	\$424,000
HAWKINS	Rural Access	SR-31	(FLAT GAP RD.) FROM MOORESBURG TO ADAMS LANE (***) (RE-BUDGETED-ROW)	4.510	\$7,200,000
HAWKINS	Rural Access	SR-66	FROM SR-34 IN BULLS GAP TO SOUTH OF SPEEDWELL ROAD./OLD HIGHWAY 66	5.620	\$32,400,000
HAYWOOD	Local Bridges	0A152	ESTANAULA RD. BRIDGE OVER BRANCH	0.010	\$541,000
HAYWOOD	Local Bridges	0A096	STURDIVANT RD. BRIDGE OVER BRANCH	0.010	\$487,000
HAYWOOD	Local Bridges	0A040	GARRETT RD. BRIDGE OVER LOST CREEK	0.010	\$514,000
HAYWOOD	State Bridges	US-70 (SR-1)	HWY. 70 E. BRIDGE OVER MUDDY CREEK	0.010	\$946,000
HAYWOOD	Local Bridges	1443	STANTON KOKO RD. BRIDGE OVER PRAIRIE CREEK, LM 2.54	0.000	\$1,129,176
HAYWOOD	Local Bridges	1482	NUNN RD. BRIDGE OVER DISTRICT BRANCH	0.010	\$481,000
HAYWOOD	Local Bridges	857	MT. PLEASANT RD. BRIDGE OVER RICHLAND CREEK	0.010	\$700,000

Data current as of 12/5/2016 28 of 60





County	Program	Route	Project Description	Length (mi.)	Est. Cost to Completion
HAYWOOD	State Bridges	US-70 (SR-1)	HWY. 70 E. BRIDGE OVER BRANCH	0.010	\$751,000
HAYWOOD	Local Bridges	0A035	TOULON RD. BRIDGE OVER BRANCH	0.010	\$485,000
HAYWOOD	Local Bridges	0A076	GILLISPIE RD. BRIDGE OVER BRANCH	0.010	\$455,000
HAYWOOD	Rural Access	SR-19	FROM EAST OF BINFORD ROAD TO EAST OF BOBBY MANN ROAD (***)	3.900	\$8,300,000
HAYWOOD	Rural Access	SR-19	(BROWNSVILLE BYPASS), FROM EAST OF SR-87 TO WEST OF WINDROW ROAD	3.200	\$19,400,000
HAYWOOD	Rural Access	SR-19	FROM LAUDERDALE COUNTY LINE TO EAST OF BINFORD ROAD (***)	4.000	\$8,200,000
HAYWOOD	Rural Access	SR-19	FROM EAST OF BOBBY MANN ROAD TO EAST OF SR-87(***)	3.210	\$8,400,000
HENDERSON	Local Bridges	0A238	WAKE FOREST RD. BRIDGE OVER BIG HURRICANE DRAINAGE	0.010	\$379,000
HENDERSON	Local Bridges	0A264	BELTON ROBISON RD. BRIDGE OVER BEECH RIVER	0.010	\$808,000
HENDERSON	Local Bridges	0A266	ROCK HILL RD. BRIDGE OVER HALEY CREEK	0.010	\$509,000
HENDERSON	Local Bridges	0A327	DYER RD. BRIDGE OVER MIDDLE PRONG DOE CREEK	0.010	\$251,000
HENDERSON	Rural Access	SR-459	(LEXINGTON BYPASS), FROM SR-22, SOUTH OF LEXINGTON TO US-412 (SR-20), EAST OF LEXINGTON (***)	3.150	\$17,600,000
HENDERSON	Rural Access	SR-459	(LEXINGTON BYPASS), FROM US-412 (SR-20), WEST OF LEXINGTON TO SR-22, SOUTH OF LEXINGTON (***)	4.380	\$29,700,000
HENRY	Local Bridges	1715	SHADY GROVE RD. BRIDGE OVER THOMPSON CREEK	0.010	\$607,000
HENRY	Local Bridges	0A210	RED TOP HILL RD. BRIDGE OVER BLOOD RIVER	0.010	\$739,000
HENRY	Local Bridges	0A113	TERRAPIN CREEK RD. BRIDGE OVER BRANCH	0.010	\$262,000

Data current as of 12/5/2016 29 of 60





County	Program	Route	Project Description	Length (mi.)	Est. Cost to Completion
HENRY	Local Bridges	1715	SHADY GROVE RD. BRIDGE OVER HOLLEY FORK CREEK	0.010	\$173,000
HENRY	Local Bridges	0A072	GOLDSTON SPRINGS RD. BRIDGE OVER CLEAR CREEK	0.010	\$403,000
HENRY	Local Bridges	0A113	TERRAPIN CREEK RD. BRIDGE OVER SUGAR CREEK	0.010	\$974,000
HENRY	Local Bridges	0A434	HAGLER RIDGE RD. BRIDGE OVER CLENDON CREEK	0.010	\$434,000
HENRY	Local Bridges	0A572	GUM SPRINGS RD. BRIDGE OVER MIDDLE FORK OBION RIVER	0.010	\$535,000
HENRY	Local Bridges	0A058	BIRDS CREEK RD. BRIDGE OVER BIRDS CREEK	0.010	\$410,000
HENRY	Local Bridges	0A118	KUYKENDALL RD. BRIDGE OVER SANDY BRANCH	0.010	\$667,000
HENRY	Rural Access	US-641 (SR- 54)	FROM NEAR SMITH ROAD TO KENTUCKY STATE LINE	10.920	\$24,363,300
HICKMAN	Local Bridges	942	CANE CREEK RD. BRIDGE OVER CANE CREEK	0.010	\$2,332,000
HICKMAN	Local Bridges	0A104	TOM PATTON RD. BRIDGE OVER JONES CREEK	0.010	\$125,000
HICKMAN	Local Bridges	0A325	W. BEAVERDAM RD. BRIDGE OVER BEAVER DAM CREEK	0.010	\$1,108,000
HICKMAN	Local Bridges	0A366	E. PLUNDERS CREEK RD. BRIDGE OVER PINEY RIVER	0.010	\$410,000
HICKMAN	Local Bridges	1848	GRAYS BEND RD. BRIDGE OVER HALEY CREEK	0.010	\$586,000
HICKMAN	Local Bridges	0A542	BRIAR POND RD. BRIDGE OVER BLOWING SPRINGS	0.010	\$424,000
HICKMAN	State Bridges	SR-50	HWY. 50 BRIDGE OVER DUCK RIVER	0.010	\$9,119,000
HICKMAN	Local Bridges	1846	TOTTYS BEND RD. BRIDGE OVER ARNOLD BRANCH	0.010	\$226,000
HICKMAN	Local Bridges	0A128	FRIENDSHIP LN. BRIDGE OVER MILL CREEK	0.010	\$466,000

Data current as of 12/5/2016 30 of 60



County	Program	Route	Project Description	Length (mi.)	Est. Cost to Completion
HICKMAN	Local Bridges	0A270	UGLY CREEK RD. BRIDGE OVER BLUE BUCK CREEK	0.010	\$590,000
HICKMAN	State Bridges	SR-50	MINNIE PEARL MEMORIAL HWY BRIDGE OVER DUCK RIVER	0.010	\$5,510,000
HICKMAN	Local Bridges	0A100	S. TATUM CREEK RD. BRIDGE OVER TATUM CREEK	0.010	\$227,000
HICKMAN	Local Bridges	961	GOODRICH RD. BRIDGE OVER BRANCH	0.010	\$275,000
HICKMAN	Local Bridges	1846	TOTTYS BEND RD. BRIDGE OVER DUCK RIVER	0.010	\$2,540,000
HICKMAN	Local Bridges	0A170	WASHER RD. BRIDGE OVER MILL CREEK	0.010	\$1,094,000
HICKMAN	Local Bridges	0A756	BARNHILL LN. BRIDGE OVER HALEY CREEK	0.010	\$520,000
HICKMAN	Local Bridges	961	GOODRICH RD. BRIDGE OVER BIRD CREEK	0.010	\$928,000
HICKMAN	Local Bridges	0A176	BAKER HOLLOW RD. BRIDGE OVER LITTLE SPRING CREEK	0.010	\$238,000
HICKMAN	Local Bridges	0A325	W. BEAVERDAM RD. BRIDGE OVER WADES BRANCH	0.010	\$557,000
HICKMAN	Local Bridges	0A330	SPRING RD. BRIDGE OVER INDIAN CREEK	0.010	\$335,000
HICKMAN	Local Bridges	0A802	YATES LN. BRIDGE OVER GARNER CREEK	0.010	\$574,000
HICKMAN	Safety	SR-100	SR-100 AND SR-48 INTERSECTION IMPROVEMENTS	0.100	\$2,000,000
HICKMAN, DICKSON	Rural Access	SR-46	SR-46 FROM I-40 TO THE INTERSECTION OF SR-100 AND SR-7	6.520	\$85,224,000
HOUSTON	State Bridges	SR-49	E. MAIN ST. BRIDGE OVER WELLS CREEK	0.010	\$162,900
HOUSTON	Local Bridges	0A410	CARL NORFLEET LN. BRIDGE OVER POLLARD BRANCH	0.010	\$442,000
HOUSTON	Local Bridges	1783	TANK HILL RD. BRIDGE OVER ERIN BRANCH	0.010	\$68,000

Data current as of 12/5/2016 31 of 60




County	Program	Route	Project Description	Length (mi.)	Est. Cost to Completion
HOUSTON	Local Bridges	0A018	HURRICANE LANDING RD. BRIDGE OVER HURRICANE CREEK	0.010	\$154,000
HOUSTON	Safety	SR-49	FROM SR-13 TO SR-46 (SAFETY IMPROVEMENTS)	9.150	\$2,567,000
HUMPHREYS	Local Bridges	0A279	WEED LN. BRIDGE OVER BLUE CREEK	0.010	\$986,000
HUMPHREYS	Local Bridges	0A223	LEE LN. BRIDGE OVER INDIAN CREEK	0.010	\$428,000
HUMPHREYS	Local Bridges	0A239	TUMBLING CREEK RD. BRIDGE OVER TUMBLING CREEK	0.010	\$719,000
HUMPHREYS	Local Bridges	1794	CUBA LANDING RD. BRIDGE OVER NORTH FORK BLUE CREEK	0.010	\$1,186,000
HUMPHREYS	Local Bridges	0A144	DRY HOLLOW RD. BRIDGE OVER BRANCH	0.010	\$428,000
HUMPHREYS	State Bridges	SR-13	STATE HWY. 13 BRIDGE OVER BLACK BRANCH	0.010	\$232,000
HUMPHREYS	State Bridges	I-40	I-40 BRIDGE OVER BUFFALO RIVER	0.010	\$18,724,000
HUMPHREYS	State Bridges	I-40	I-40 BRIDGE OVER BUFFALO RIVER	0.010	\$4,058,000
HUMPHREYS	State Bridges	SR-13	N. CHURCH ST. BRIDGE OVER SR-13 / TRACE CR	0.010	\$3,443,000
HUMPHREYS	Local Bridges	0A171	SMITH BRANCH RD. BRIDGE OVER WHITE OAK CREEK	0.010	\$497,000
HUMPHREYS	Local Bridges	0A276	TATEM LN. BRIDGE OVER BLUE CREEK	0.010	\$1,061,000
HUMPHREYS	Local Bridges	1779	INDIAN CREEK RD. BRIDGE OVER HURRICANE CREEK	0.010	\$64,000
HUMPHREYS	Local Bridges	0A341	CEDAR GROVE RD. BRIDGE OVER HURRICANE CREEK	0.010	\$2,422,000
HUMPHREYS	Local Bridges	0A058	HEMBY CEMETERY LN. BRIDGE OVER HEMBY BRANCH	0.010	\$371,000
HUMPHREYS	Local Bridges	0A124	PATRICK RD. BRIDGE OVER WHITE OAK CREEK	0.010	\$115,000

Data current as of 12/5/2016 32 of 60



County	Program	Route	Project Description	Length (mi.)	Est. Cost to Completion
HUMPHREYS	Local Bridges	0A239	TUMBLING CREEK RD. BRIDGE OVER TUMBLING CREEK	0.010	\$721,000
HUMPHREYS	Local Bridges	0A281	CROCKETT MURPHREE LN. BRIDGE OVER NFA A281 / I40	0.010	\$2,042,000
HUMPHREYS	Local Bridges	910	BAKERVILLE RD. BRIDGE OVER DUCK RIVER, LM 15.71	0.000	\$9,689,569
HUMPHREYS	Rural Access	SR-13	FROM THE PERRY COUNTY LINE TO I-40	3.410	\$8,500,000
JACKSON	Local Bridges	0A021	COX HOLLOW RD. BRIDGE OVER WARTRACE CREEK	0.010	\$376,000
JACKSON, PUTNAM	Safety	SR-96	(MARTIN CREEK RD.) FROM SR-53 TO US-70N (SR-24), (SPOT IMPROVMENTS, SAFETY IMPROVEMENTS)	8.670	\$10,000,000
JEFFERSON	State Bridges	I-81	I-81 BRIDGE OVER RAMP TO I-40 RT LN ONLY	0.010	\$2,659,000
JEFFERSON	Local Bridges	0A082	DAY RD. BRIDGE OVER LOST CREEK	0.010	\$487,000
JEFFERSON	Local Bridges	0A482	HEBRON CHURCH RD. BRIDGE OVER DUMPLIN CREEK	0.010	\$451,000
JEFFERSON	State Bridges	US-25W (SR- 9)	US-25W BRIDGE OVER KOONTZ CREEK	0.010	\$2,027,000
JEFFERSON	Local Bridges	2516	BELL RD. BRIDGE OVER CARTER CREEK	0.010	\$442,000
JEFFERSON	Local Bridges	0A897	SEAHORN RD. BRIDGE OVER LOST CREEK	0.010	\$175,000
JEFFERSON	Local Bridges	2453	LOST CREEK RD. BRIDGE OVER LEWIS CREEK	0.010	\$397,000
JEFFERSON	State Bridges	I-40	BRIDGE OVER FRENCH BROAD RIVER, LM 14.70	0.000	\$59,722,993
JEFFERSON	Local Bridges	2510	MINE RD. BRIDGE OVER LOST CREEK	0.010	\$97,000
JEFFERSON	State Bridges	US-25W (SR- 9)	E. MEETING ST. BRIDGE OVER RIMMER CREEK	0.010	\$2,008,000

Data current as of 12/5/2016 33 of 60



TN	TDOT Department of
	Transportation

County	Program	Route	Project Description	Length (mi.)	Est. Cost to Completion
JEFFERSON	Local Bridges	2510	MINE RD. BRIDGE OVER LOST CREEK	0.010	\$445,000
JEFFERSON	Local Bridges	2457	WITT RD. BRIDGE OVER LONG CREEK	0.010	\$841,000
JEFFERSON	Local Bridges	2500	ZIRKLE RD. BRIDGE OVER KOONTZ CREEK	0.010	\$520,000
JEFFERSON	Local Bridges	0A579	CARMICHAEL RD. BRIDGE OVER LONG CREEK	0.010	\$202,000
JEFFERSON	Local Bridges	1430	SPRING CREEK RD. BRIDGE OVER LONG CREEK	0.010	\$170,000
JEFFERSON	Interstate	I-81	I-40 TO SR-341 ROY MESSER HWY.	3.810	\$49,569,000
JOHNSON	Local Bridges	0A064	STAGE COACH LOOP BRIDGE OVER DOE CREEK	0.010	\$199,000
JOHNSON	Local Bridges	0A296	FORGE CREEK CIR. BRIDGE OVER FORGE CREEK	0.010	\$349,000
JOHNSON	Local Bridges	0A409	LITTLE DRY RUN RD. BRIDGE OVER ROAN CREEK	0.010	\$986,000
JOHNSON	Local Bridges	0A375	SLIMP BRANCH RD. BRIDGE OVER ROAN CREEK	0.010	\$943,000
JOHNSON	Rural Access	SR-91	FROM NEAR COLD SPRINGS ROAD TO THE VIRGINIA STATE LINE	7.810	\$90,000,000
KNOX	Local Bridges	0C899	JACKSON AVE., BRS OV RAMP TO GAY ST/GROUND AT LM 0.24 AND LM 0.26 IN KNOXVILLE	0.000	\$5,107,383
KNOX	State Bridges	I-275	I-275 BRIDGE OVER I-275 / ELM STREET	0.010	\$3,686,000
KNOX	State Bridges	I-40	I-40 BRIDGE OVER I-40-LL / 17TH. STREET	0.010	\$2,903,000
KNOX	State Bridges	SR-332	S. NORTHSHORE DR. BRIDGE OVER SINKING CREEK	0.010	\$2,711,000
KNOX	State Bridges	I-40	I-40 BRIDGE OVER I-40 / WESLEY RD.	0.010	\$2,483,000
KNOX	Interstate	I-75	FROM EMORY ROAD (SR-131) TO RACCOON VALLEY ROAD (SR-170)	4.850	\$95,480,561

34 of 60 Data current as of 12/5/2016



County	Program	Route	Project Description	Length (mi.)	Est. Cost to Completion
KNOX	Interstate	I-75	INTERCHANGE AT I-640/275 (SHARPS GAP)	0.860	\$75,000,000
KNOX	Trade	US-129 (SR- 115)	(ALCOA HWY.) FROM NORTH OF LITTLE RIVER TO NORTH OF MALONEY ROAD	2.490	\$39,000,000
KNOX	Trade	US-129 (SR- 115)	(ALCOA HWY.) FROM WOODSON DRIVE TO CHEROKEE TRAIL INTERCHANGE	1.140	\$25,600,000
KNOX	Urban Growth	SR-131	(E. EMORY RD.) FROM SR-331 TO SR-33	4.840	\$62,244,000
KNOX	Technology	I-75	ITS EXPANSION FROM MM 109.6 TO JUST BEFORE SR-61 (EXIT 122)	13.030	\$2,000,000
KNOX	Safety	SR-1/SR-332	(KINGSTON PK.) INTERSECTION WITH SR-332 (NORTHSHORE DR.)	0.190	\$12,000,000
KNOX	Interstate	I-40	INTERCHANGE WITH I-275 (I-40 WESTBOUND APPROACH)	0.330	\$50,000,000
KNOX	Urban Growth	SR-62	(OAK RIDGE HWY.) FROM SCHAAD ROAD TO SR- 131	4.220	\$69,300,000
KNOX	Safety	SR-162	(PELLISSIPPI PKWY) INTERCHANGE WITH SR-62 (OAK RIDGE HWY) IN SOLWAY	0.450	\$13,300,000
KNOX, BLOUNT, SEVIER	Safety	US-441 (SR- 71)	(CHAPMAN HWY) BLOUNT AVE TO SR-338 (BOYDS CREEK HWY) IN SEYMOUR, OPERATIONS & SAFETY IMPROVEMENTS (MULTIPLE LOCATIONS)	10.280	\$45,268,000
KNOX, SEVIER	Technology	I-40	ITS EXPANSION FROM STRAWBERRY PLAINS PIKE (EXIT 398) INTERCHANGE TO SR-66 (SEVIERVILLE, EXIT 407) INTERCHANGE	9.170	\$2,915,000
LAKE	Local Bridges	2155	FREE BRIDGE RD. BRIDGE OVER RUNNING REELFOOT BAYOU	0.010	\$985,000
LAKE, OBION	Rural Access	SR-21	FROM SR-78 RO SR-22	5.600	\$14,000,000
LAUDERDALE	Local Bridges	0A121	DEE WEBB RD. BRIDGE OVER KNOB CREEK	0.010	\$569,000
LAUDERDALE	Local Bridges	0A257	COON DANCE RD. BRIDGE OVER BRANCH	0.010	\$395,000

Data current as of 12/5/2016 35 of 60



County	Program	Route	Project Description	Length (mi.)	Est. Cost to Completion
LAUDERDALE	Local Bridges	0A164	KELLAR AVENUE, BRIDGE OVER HYDE CREEK IN RIPLEY, LM 1.07	0.000	\$1,139,020
LAUDERDALE	Local Bridges	4495	UNIONVILLE RD. BRIDGE OVER CHAMBERS BRANCH, LM 2.28	0.000	\$758,088
LAUDERDALE	Local Bridges	0A110	TURKEY HILL RD. BRIDGE OVER BRANCH	0.010	\$757,000
LAUDERDALE	Local Bridges	0A140	OLDS RD. BRIDGE OVER BRANCH	0.010	\$662,000
LAUDERDALE	Local Bridges	0A257	COON DANCE RD. BRIDGE OVER BRANCH	0.010	\$448,000
LAUDERDALE	Local Bridges	0A291	PARCHMAN RD. BRIDGE OVER BRANCH	0.010	\$169,000
LAUDERDALE	Local Bridges	821	TWIN RIVERS RD. BRIDGE OVER OVERFLOW	0.010	\$1,280,000
LAUDERDALE	Local Bridges	0A523	OLD BROWNSVILLE RD. BRIDGE OVER BRANCH	0.010	\$508,000
LAUDERDALE	Local Bridges	0A316	JOHN MOORER RD. BRIDGE OVER OVERFLOW	0.010	\$424,000
LAUDERDALE	State Bridges	SR-87	SR-87 BRIDGE OVER OVERFLOW	0.010	\$508,000
LAUDERDALE	Local Bridges	0A099	DR. LEWIS RD. BRIDGE OVER BRANCH	0.010	\$223,000
LAUDERDALE	Local Bridges	821	TWIN RIVERS RD. BRIDGE OVER OVERFLOW	0.010	\$757,000
LAUDERDALE	Local Bridges	0A316	JOHN MOORER RD. BRIDGE OVER BRANCH	0.010	\$200,000
LAUDERDALE	Local Bridges	823	LAWRENCE RD. BRIDGE OVER SUMROW CREEK	0.010	\$1,199,000
LAUDERDALE	Local Bridges	0A142	KEY CORNER RD. BRIDGE OVER BRANCH	0.010	\$362,000
LAUDERDALE	Local Bridges	0A081	CHISHOLM LAKE ROAD OVER COLD CREEK, LM 4.63	0.000	\$1,610,870
LAUDERDALE	Local Bridges	0A064	FAYE BARFIELD RD. BRIDGE OVER BRANCH OF HATCHIE RIVER	0.010	\$509,000

Data current as of 12/5/2016 36 of 60



County	Program	Route	Project Description	Length (mi.)	Est. Cost to Completion
LAUDERDALE	Local Bridges	0A291	PARCHMAN RD. BRIDGE OVER BRANCH	0.010	\$383,000
LAUDERDALE	Local Bridges	0A094	SUTTON RD. BRIDGE OVER BRANCH	0.010	\$430,000
LAUDERDALE	Trade	I-69	FROM SOUTH OF SR-19 TO SOUTH OF COFFEE SHOP ROAD	4.140	\$50,449,720
LAUDERDALE	Trade	I-69	FROM SOUTH OF DRY HILL ROAD TO NORTH OF SR-88	5.640	\$65,726,300
LAUDERDALE	Rural Access	SR-19	FROM EAST OF EASTLAND AVE. TO HAYWOOD COUNTY LINE (***)	3.940	\$11,800,000
LAUDERDALE	Trade	I-69	FROM SOUTH OF SR-87 TO SOUTH OF SR-19	5.440	\$78,580,000
LAUDERDALE	Trade	I-69	FROM SOUTH OF COFFEE SHOP ROAD TO SOUTH OF DRY HILL ROAD	5.150	\$74,000,000
LAUDERDALE, TIPTON	Trade	I-69	FROM LEIGH'S CHAPEL ROAD TO SOUTH OF SR-87	3.320	\$47,900,000
LAWRENCE	Local Bridges	1426	BUSBY RD. BRIDGE OVER SHOAL CREEK	0.010	\$1,687,000
LAWRENCE	Local Bridges	0A197	PLEASANT VALLEY RD. BRIDGE OVER DRY WEAKLEY CREEK	0.010	\$184,000
LEWIS	Local Bridges	0A098	SICKLER RD. BRIDGE OVER BUFFALO RIVER	0.010	\$940,000
LINCOLN	Local Bridges	0A165	PROVIDENCE RD. BRIDGE OVER BRANCH	0.010	\$352,000
LINCOLN	Local Bridges	0A405	KIDD LN. BRIDGE OVER ELK RIVER	0.010	\$3,862,000
LINCOLN	Local Bridges	0A001	STEELMAN RD. BRIDGE OVER EAST FORK MULBERRY CREEK	0.010	\$686,000
LINCOLN	Local Bridges	1967	WELLS LEE RD. BRIDGE OVER BIG HUCKLEBERRY CREEK	0.010	\$830,000
LINCOLN	Local Bridges	0A187	PROVIDENCE RD. BRIDGE OVER MULBERRY CREEK	0.010	\$751,000

Data current as of 12/5/2016 37 of 60





County	Program	Route	Project Description	Length (mi.)	Est. Cost to Completion
LINCOLN	Rural Access	US-231/431 (SR-10)	(HUNTSVILLE HWY.) FROM SOUTH OF ELK RIVER TO THE INTERSECTION OF SR-110	1.410	\$17,766,000
LOUDON	State Bridges	I-40	I-40 BRIDGE OVER I-75 NBL	0.010	\$5,105,000
LOUDON	Local Bridges	1251	SUGAR LIMB RD. BRIDGE OVER I-75	0.010	\$3,667,000
LOUDON	Local Bridges	0A808	ELM ST. BRIDGE OVER BACON CREEK	0.010	\$89,000
LOUDON	Interstate	I-75	FROM POND CREEK ROAD (SR-323) TO THE I-40/I-75 JUNCTION	16.030	\$200,182,597
MACON	Local Bridges	02087	SYCAMORE VALLEY RD. BRIDGE OVER BRANCH	0.010	\$251,000
MACON	Safety	SR-56	VARIOUS SAFETY PROJECTS	20.110	\$150,000
MADISON	State Bridges	SR-223	SHADY GROVE RD. BRIDGE OVER BRANCH	0.010	\$440,000
MADISON	Local Bridges	3043	AIRWAYS BLVD. BRIDGE OVER BRANCH	0.010	\$1,196,000
MADISON	Local Bridges	3058	JACKSON ST. BRIDGE OVER WEST TENNESSEE RR	0.010	\$1,660,000
MADISON	Local Bridges	0A166	GEORGE ANDERSON RD. BRIDGE OVER OVERFLOW	0.010	\$515,000
MADISON	Local Bridges	0A364	AGINS RD. BRIDGE OVER OVERFLOW	0.010	\$476,000
MADISON	Local Bridges	0A386	VINSON RD. BRIDGE OVER OVERFLOW	0.010	\$175,000
MADISON	Local Bridges	868	MIFFLIN RD. BRIDGE OVER BRANCH	0.010	\$509,000
MADISON	Local Bridges	0A980	WESTOVER RD. BRIDGE OVER OVERFLOW	0.010	\$1,858,000
MADISON	Local Bridges	0A538	HICKS AVE. BRIDGE OVER BOND CREEK	0.010	\$409,000
MADISON	Local Bridges	0A310	JOHN BROWN RD. BRIDGE OVER BRANCH	0.010	\$712,000
MADISON	State Bridges	SR-152	LAW RD. BRIDGE OVER I-40	0.010	\$2,009,000

Data current as of 12/5/2016 38 of 60



County	Program	Route	Project Description	Length (mi.)	Est. Cost to Completion
MADISON	Local Bridges	0A980	WESTOVER RD. BRIDGE OVER ANDERSON BRANCH	0.010	\$355,000
MADISON	Local Bridges	0A980	WESTOVER RD. BRIDGE OVER OVERFLOW	0.010	\$1,643,000
MADISON	Local Bridges	0A092	TURNER LOOP BRIDGE OVER BRANCH	0.010	\$713,000
MADISON	Local Bridges	0A224	WALTER HELMS CUT-OFF RD. BRIDGE OVER BRANCH	0.010	\$352,000
MADISON	Local Bridges	0A980	WESTOVER RD. BRIDGE OVER OVERFLOW	0.010	\$1,267,000
MADISON	Local Bridges	870	COLLINS RD. BRIDGE OVER COBB CREEK	0.010	\$196,000
MADISON	Local Bridges	0A603	1ST ST. BRIDGE OVER ANDERSON BRANCH	0.010	\$281,000
MADISON	Interstate	I-40	FROM EAST OF SR-5 (US-45) TO SR-1 (US-70) IN JACKSON	4.620	\$46,800,000
MADISON	Trade	SR-18	(BOLIVAR HWY.) FROM NORTH OF MEDON- MALESUS ROAD TO US-45 (SR-5) IN JACKSON (***)	6.760	\$17,400,000
MADISON	Urban Growth	US-45 BP (SR- 186)	(SOUTHERN BYPASS) SR-186 FROM SR-1 (AIRWAYS BLVD.) TO SR-5 (SO HIGHLAND AVE.) IN JACKSON	5.300	\$162,948,000
MADISON	Technology	I-40	ITS EXPANSION ALONG I-40 IN THE JACKSON AREA	10.460	\$1,600,000
MADISON	Interstate	I-40	FROM WEST OF US-412 (SR-20, HOLLYWOOD DRIVE) TO WEST OF US-45 BYPASS (SR-186)	1.620	\$19,500,000
MARION	Local Bridges	2153	ORME RD. BRIDGE OVER DRY CREEK	0.010	\$418,000
MARION	Rural Access	SR-156	APPROX 1 MILE WEST OF CEDAR AVE IN SOUTH PITTSBURG TO APPROXIMATELY 1.7 MILES WEST	0.700	\$8,000,000
MARION	Rural Access	US-64/72 (SR- 2)	FROM KIMBALL TO JASPER	3.190	\$27,984,000
MARSHALL	Local Bridges	0A273	E. HILL AVE. BRIDGE OVER CSX R/R	0.010	\$859,000
MARSHALL	State Bridges	US-31A (SR- 11)	NASHVILLE HWY. BRIDGE OVER ROCK CREEK	0.010	\$3,542,000



County	Program	Route	Project Description	Length (mi.)	Est. Cost to Completion
MARSHALL	Local Bridges	0A261	HATCHETT ROAD, BRIDGE OVER HATCHETT RIVER IN CORNERSVILLE, LM 0.12	0.000	\$547,963
MARSHALL	State Bridges	SR-130	HIGH ST. BRIDGE OVER CANE CREEK	0.010	\$2,024,000
MAURY	Local Bridges	0A064	ROBERTS BEND RD. BRIDGE OVER DUCK RIVER	0.010	\$709,000
MAURY	Local Bridges	0A408	ASHWOOD RD. BRIDGE OVER BIG BIGBY CREEK	0.010	\$607,000
MAURY	State Bridges	SR-247	SNOW CREEK RD. BRIDGE OVER LEIPERS CREEK	0.010	\$337,000
MAURY	Local Bridges	04624	MT. OLIVET RD. BRIDGE OVER BEAR CREEK	0.010	\$373,000
MAURY	Local Bridges	0A326	MARTIN HOLLOW RD. BRIDGE OVER S. FK. FOUNTAIN CREEK	0.010	\$785,000
MAURY	Local Bridges	0A048	VESTAL HOLLOW RD. BRIDGE OVER LEIPERS CREEK	0.010	\$601,000
MAURY	Local Bridges	1897	HOWARD BRIDGE RD. BRIDGE OVER DUCK RIVER	0.010	\$2,453,000
MAURY	Local Bridges	0A068	ALGIE SEWELL RD. BRIDGE OVER LEIPERS CREEK	0.010	\$629,000
MAURY	Local Bridges	0A358	OLD HWY. 43 BRIDGE OVER BIG BIGBY BRANCH	0.010	\$1,480,000
MAURY	Local Bridges	0A381	ARROW MINES RD. BRIDGE OVER SUGAR CREEK	0.010	\$383,000
MAURY	Local Bridges	0A161	CRANFORD HOLLOW RD. BRIDGE OVER BRANCH	0.010	\$139,000
MAURY	State Bridges	SR-243	N. MAIN ST. BRIDGE OVER SUGAR CREEK	0.010	\$2,129,000
MAURY	Local Bridges	03194	N. JAMES M. CAMPBELL BLVD BRIDGE OVER TENNESSEE SOUTHERN R/R	0.010	\$220,000
MAURY	Local Bridges	0A570	OLD SOWELL MILL PK. BRIDGE OVER DUCK RIVER	0.010	\$3,190,000
MAURY	Local Bridges	0A163	MARTIN DR. BRIDGE OVER LYTLE CREEK	0.010	\$268,000

Data current as of 12/5/2016 40 of 60



County	Program	Route	Project Description	Length (mi.)	Est. Cost to Completion
MAURY	Local Bridges	0A177	CARPENTER BRIDGE RD. BRIDGE OVER PUMPKIN CREEK	0.010	\$394,000
MAURY	Local Bridges	0A326	MARTIN HOLLOW RD. BRIDGE OVER CAMPBELL STATION BRANCH	0.010	\$499,000
MAURY	Local Bridges	0A424	CURRY BRANCH RD. BRIDGE OVER BAPTIST CREEK	0.010	\$679,000
MAURY	Local Bridges	0B021	CRAIG BRIDGE RD. BRIDGE OVER DUCK RIVER	0.010	\$3,304,000
MAURY	Local Bridges	0B310	OLD SOWELL MILL PK. BRIDGE OVER CEDAR CREEK	0.010	\$428,000
MAURY	Local Bridges	01924	SEAVY HIGHT RD. BRIDGE OVER FOUNTAIN CREEK	0.010	\$1,784,000
MAURY	Local Bridges	02733	LAWRENCEBURG HWY. BRIDGE OVER RATTLESNAKE FALLS BRANCH	0.010	\$931,000
MAURY	Local Bridges	0A064	ROBERTS BEND LN. BRIDGE OVER KNOB CREEK	0.010	\$544,000
MAURY	Local Bridges	0B561	JOHN LUNN RD. BRIDGE OVER AENON CREEK	0.010	\$662,000
MAURY	Local Bridges	0A051	MARTIN ERVIN RD. BRIDGE OVER LEIPERS CREEK	0.010	\$433,000
MAURY	Local Bridges	0A412	ROY THOMPSON RD. BRIDGE OVER DOG BRANCH	0.010	\$106,000
MAURY	Local Bridges	01916	BIGBYVILLE RD. BRIDGE OVER LITTLE BIGBY CREEK	0.010	\$185,000
MAURY	Local Bridges	02733	LAWRENCEBURG HWY. BRIDGE OVER TENNESSEE SOUTHERN RR	0.010	\$1,355,000
MAURY	Local Bridges	0A189	DAIMWOOD RD. BRIDGE OVER CEDAR CREEK	0.010	\$224,000
MAURY	Local Bridges	0B625	JONES VALLEY RD. BRIDGE OVER BRANCH	0.010	\$235,000
MAURY	Interstate	I-65	US-412 (SR-99), INTERCHANGE MODIFICATION	0.800	\$5,600,000
MAURY, LEWIS	Rural Access	SR-166	FROM WEST OF US-43 (SR-6) TO US-412 (SR-99) @ LEWIS COUNTY LINE	6.230	\$60,500,000

Data current as of 12/5/2016 41 of 60



County	Program	Route	Project Description	Length (mi.)	Est. Cost to Completion
MAURY, WILLIAMSON	Urban Growth	US-31	COLUMBIA PIKE WIDENING OF US-31 (COLUMBIA PIKE) DUPLEX RD. IN SPRING HILL TO I-840 IN THOMPSON'S STATION	3.280	\$60,000,000
MCMINN	State Bridges	SR-39	SR-39 BRIDGE OVER MIDDLE CREEK	0.010	\$2,482,000
MCMINN	State Bridges	SR-163	ETOWAH RD. BRIDGE OVER CONASAUGA CREEK	0.010	\$2,216,000
MCMINN	Interstate	I-75	INTERCHANGE IMPROVEMENTS AT SR-30 AND SR-305 (RAMP TERMINALS AND SIGNALS)	0.920	\$2,035,000
MCNAIRY	Local Bridges	01657	BUTLER CHAPEL RD. BRIDGE OVER INDIAN CREEK	0.010	\$811,000
MCNAIRY	State Bridges	SR-57	SR-57 BRIDGE OVER BRANCH	0.010	\$2,266,000
MCNAIRY	State Bridges	SR-57	SR-57 BRIDGE OVER OVERFLOW	0.010	\$2,540,000
MCNAIRY	Local Bridges	0A658	MT. VINSON RD. BRIDGE OVER CLEAR CREEK	0.010	\$154,000
MCNAIRY	State Bridges	US-64 (SR-15)	COURT AVE. BRIDGE OVER CYPRESS CREEK	0.010	\$4,108,000
MEIGS	Local Bridges	0A022	BIG SEWEE RD. BRIDGE OVER SEWEE CREEK	0.010	\$1,156,000
MEIGS	Local Bridges	0A733	W. MEMORIAL DR. BRIDGE OVER DECATUR BRANCH	0.010	\$526,000
MONROE	State Bridges	US-11 (SR-2)	S. MAIN ST. BRIDGE OVER SWEETWATER CREEK	0.010	\$2,000,000
MONROE	Local Bridges	01139	MT. PLEASANT RD. BRIDGE OVER MULBERRY CREEK	0.010	\$196,000
MONROE	Local Bridges	02344	POVO RD. BRIDGE OVER NORTH FORK NOTCHY CREEK	0.010	\$214,000
MONROE	Local Bridges	02344	POVO RD. BRIDGE OVER NORTH FORK NOTCHY CREEK	0.010	\$190,000
MONROE	Rural Access	SR-322	(SWEETWATER VONORE RD.) FROM SHEPPARD ROAD TO SR-72 (***)	2.000	\$8,500,000

Data current as of 12/5/2016 42 of 60



County	Program	Route	Project Description	Length (mi.)	Est. Cost to Completion
MONROE	Rural Access	SR-322	(SWEEETWATER VONORE RD.) FROM SWEETWATER-VONORE ROAD TO SHEPPARD ROAD (***)	5.140	\$24,000,000
MONTGOMERY	Local Bridges	00975	DOTSONVILLE RD. BRIDGE OVER CUMMINGS CREEK	0.010	\$760,000
MONTGOMERY	Local Bridges	01863	COOPER CREEK RD. BRIDGE OVER BRANCH	0.010	\$241,000
MONTGOMERY	Local Bridges	03148	DUNBAR CAVE RD. BRIDGE OVER BRANCH	0.010	\$277,000
MONTGOMERY	Local Bridges	0A009	SULPHUR SPRINGS RD. BRIDGE OVER SULPHUR BRANCH	0.010	\$461,000
MONTGOMERY	Local Bridges	01861	BUDDS CREEK RD. BRIDGE OVER BUDDS CREEK	0.010	\$799,000
MONTGOMERY	Local Bridges	0A089	RINGGOLD RD. BRIDGE OVER IC R/R (REMOVED)	0.010	\$1,432,000
MONTGOMERY	Local Bridges	0A394	AKIN RD. BRIDGE OVER LOUISE CREEK	0.010	\$580,000
MONTGOMERY	Local Bridges	01888	SHADY GROVE RD. BRIDGE OVER MCADOO CREEK	0.010	\$383,000
MONTGOMERY	State Bridges	SR-13	KRAFT ST. BRIDGE OVER IC R/R (REMOVED)	0.010	\$2,701,000
MONTGOMERY	Interstate	I-24	FROM TN STATE LINE TO SR-76 (EXIT 11)	10.630	\$150,105,000
MONTGOMERY	Urban Growth	SR-48	(TRENTON ROAD), FROM SR-374 TO I- 24	3.720	\$36,700,000
MONTGOMERY	Trade	SR-374	FROM DOTSONVILLE ROAD TO US-79 (SR-76) (RE-BUDGETED-ROW&STAGE CONST)	2.970	\$16,600,000
MONTGOMERY	Trade	SR-149/374	SR-374; FROM DOTSONVILLE ROAD TO SR-149, SR-149 FROM SR-374 TO RIVER ROAD (RE-BUDGETED-ROW)	5.440	\$51,400,000
MONTGOMERY	Maintenance	I-24	"CLARKSVILLE" WELCOME CENTER RENOVATION	0.100	\$3,000,000
MOORE	Local Bridges	0A083	TURKEY CREEK LOOP BRIDGE OVER TURKEY CREEK	0.010	\$290,000

Data current as of 12/5/2016 43 of 60





County	Program	Route	Project Description	Length (mi.)	Est. Cost to Completion
MOORE	Safety	SR-55	SR-55 AT THE INTERSECTION OF GOODBRANCH ROAD TO MOORE COUNTY HIGH SCHOOL	0.200	\$1,680,000
MOORE	Safety	SR-55	(LYNCHBURG HWY.) SR-55 PASSING LANE FROM THE INTERSECTION AT RIDDLE ROAD TO THE 5 POINTS ROAD INTERSECTION (SAFETY IMPROVEMENTS)	1.820	\$5,040,000
MORGAN	Local Bridges	0A413	FROZEN HEAD STATE PARK RD BRIDGE OVER FLAT FORK CREEK	0.010	\$754,000
MORGAN	State Bridges	SR-298	GENESIS RD. BRIDGE OVER CLEAR CREEK	0.010	\$2,312,000
MORGAN	Local Bridges	0A409	WMA RD. BRIDGE OVER ISLAND CREEK	0.010	\$874,000
MORGAN	State Bridges	SR-116	PETROS HWY. BRIDGE OVER STOCKSTILL CREEK LM2.60	0.010	\$478,000
MORGAN	Local Bridges	2378	CAMP AUSTIN RD. BRIDGE OVER HALL BRANCH	0.010	\$479,000
MORGAN	State Bridges	SR-116	PETROS HWY. BRIDGE OVER STOCKSTILL CREEK LM 2.26	0.010	\$479,000
MORGAN	Local Bridges	0A153	HEBBERTBURG RD. BRIDGE OVER ISLAND CREEK	0.010	\$418,000
MORGAN	Local Bridges	0A253	MACEDONIA RD. BRIDGE OVER EMORY RIVER	0.010	\$550,000
MORGAN	State Bridges	US-27 (SR-29)	MORGAN COUNTY HWY. BRIDGE OVER MASSINGALE CREEK	0.010	\$263,000
MORGAN	Local Bridges	0A019	SEXTON LOOP BRIDGE OVER WHITEOAK CREEK	0.010	\$158,000
MORGAN	Rural Access	US-27 (SR-29)	FROM NORTH OF RAY CROSS RD / MOSSY RD. (FORMERLY WESTMINSTER RD.) TO SR-62 IN WARTBURG	4.910	\$39,600,000
MORGAN	Rural Access	SR-62	(KNOXVILLE HWY.) FROM OLIVER SPRINGS TO NEAR PETIT LANE	10.550	\$88,368,000
MORGAN	Rural Access	US-27 (SR-29)	FROM NORTH OF SR-328 TO NORTH OF RAY CROSS RD/MOSSY GROVE RD(FORMERLY WESTMINSTER RD)	2.700	\$63,700,000

Data current as of 12/5/2016 44 of 60





County	Program	Route	Project Description	Length (mi.)	Est. Cost to Completion
OBION	State Bridges	US-51 (SR-3)	N. US-HWY. 51 BRIDGE OVER BRANCH	0.010	\$410,000
OBION	Local Bridges	0A283	TOWN AND COUNTRY RD. BRIDGE OVER BRANCH	0.010	\$445,000
OBION	Local Bridges	2122	OLD TURNPIKE RD. BRIDGE OVER OLD OBION RIVER BED	0.010	\$799,000
OBION	Local Bridges	0A578	W. MIDDLE TRIMBLE RD. BRIDGE OVER BRANCH	0.010	\$235,000
OBION	Local Bridges	0A815	COLLEGE ST. BRIDGE OVER HARRIS FORK CREEK	0.010	\$823,000
OBION	Local Bridges	0A057	CHERRY RD. BRIDGE OVER BRANCH	0.010	\$341,000
OBION	Local Bridges	01433	S. BLUFF RD. BRIDGE OVER BROWNS CREEK	0.010	\$976,000
OBION	Local Bridges	01525	SIMMONS RD. BRIDGE OVER OVERFLOW	0.010	\$1,232,000
OBION	Local Bridges	01528	PHESBUS RD. BRIDGE OVER DAVIDSON CREEK	0.010	\$815,000
OBION	Local Bridges	1524	W. BLACK LN. RD. BRIDGE OVER MILL CREEK	0.010	\$1,064,000
OBION	Local Bridges	0A047	PATE RD. BRIDGE OVER DAVIDSON CREEK	0.010	\$460,000
OBION	Rural Access	US-45W (SR- 5)	FROM TROY STATION ROAD TO ALLIE CAMPBELL ROAD (***)	6.160	\$15,491,600
OBION	Trade	I-69	FROM SOUTH OF SR-3 TO SOUTH OF SR-5	0.370	\$9,000,000
OBION	Trade	I-69	FROM SOUTH OF SR-21 (TROY-RIVES ROAD) TO SOUTH OF US-51	4.620	\$48,200,000
OBION	Trade	I-69	FROM WEST OF SR-21 TO US-51 NEAR MAYBERRY ROAD	4.840	\$62,762,588
OBION	Trade	I-69	I-69 FROM ROGERS RD IN KENTUCKY TO SR-3 (US- 45W & US-51) IN OBION COUNTY	1.440	\$50,400,000
OBION	Trade	I-69	FROM SOUTH OF SR-5 TO WEST OF SR-21	3.990	\$12,000,000

Data current as of 12/5/2016 45 of 60





County	Program	Route	Project Description	Length (mi.)	Est. Cost to Completion
OBION	Trade	I-69	FROM 1.2 MILES SOUTH OF SR-183 TO SOUTH OF SR-21 (TROY-RIVES ROAD)	3.810	\$54,400,000
OBION	Rural Access	US-45W (SR- 5)	FROM ALLIE CAMPBELL ROAD TO US-51 (SR-3) IN UNION CITY (***)	2.290	\$13,633,000
OVERTON	Local Bridges	01506	OLD SR-42/RICKMAN RD. BRIDGE OVER CARR CREEK, LM 9.06	0.000	\$3,293,424
OVERTON	Local Bridges	0A255	BIG LAUREL CREEK RD. BRIDGE OVER BIG LAUREL CREEK	0.010	\$544,000
OVERTON	Local Bridges	01205	WINDLE COMMUNITY RD. BRIDGE OVER ROARING RIVER	0.010	\$1,228,000
OVERTON	Safety	SR-52	(JAMESTOWN HWY.) FROM SR-52/85, WEST OF ALPINE TO WEST OF PICKETT COUNTY LINE (***)	6.240	\$600,000
PERRY	Local Bridges	0A008	MOUSETAIL LANDING RD. BRIDGE OVER SPRING CREEK	0.010	\$206,000
PERRY	Local Bridges	0921	S. MILL ST. BRIDGE OVER BUFFALO RIVER	0.010	\$5,131,000
PERRY	Local Bridges	0A202	CULPS BEND RD. BRIDGE OVER WHITEOAK CREEK	0.010	\$1,034,000
PERRY	Rural Access	SR-13	3 SPOT IMPROVEMENTS AT (E,H,K), FROM SR-20 TO SOUTH OF THE HUMPHREYS COUNTY LINE	1.290	\$5,300,000
PERRY	Rural Access	SR-13	4 SPOT IMPROVEMENTS AT LOCATIONS B, C, D & F FROM SR-20 TO SOUTH OF THE HUMPHREYS COUNTY LINE	1.740	\$4,200,000
POLK	State Bridges	US-64/74 (SR- 40)	US-HWY. 64 BRIDGE OVER NORTH POTATO CREEK	0.010	\$2,999,000
POLK	State Bridges	SR-68	SR-68 BRIDGE OVER SR-40	0.010	\$2,012,000
POLK	Local Bridges	0A207	BOANERGES CHURCH RD. BRIDGE OVER OLD FORT CREEK, LM 3.29	0.000	\$330,825
POLK	Local Bridges	0A317	COLUMBUS RD. BRIDGE OVER CSX R/R, LM 1.13	0.000	\$1,022,904
POLK	State Bridges	SR-68	OCOEE ST. BRIDGE OVER DAVIS MILL CREEK	0.010	\$2,411,000

Data current as of 12/5/2016 46 of 60



County	Program	Route	Project Description	Length (mi.)	Est. Cost to Completion
POLK	Local Bridges	02268	EASLEY FORD RD, BRIDGE OVER CONASAUGA RIVER, LM 1.53	0.000	\$1,004,550
POLK	Local Bridges	02309	REYNOLDS BRIDGE RD. BRIDGE OVER OCOEE RIVER	0.010	\$886,000
POLK	State Bridges	US-64/74 (SR- 40)	US-HWY. 64 BRIDGE OVER OCOEE RIVER	0.010	\$6,968,000
POLK	Trade	US-64/74 (SR- 40)	(OCOEE RIVER GORGE BYPASS) APPALACHIA CORRIDOR "K" (PHASE 3, RE-BUDGETED CONSTR)	2.160	\$200,000,000
POLK	Trade	US-64/74 (SR- 40)	(OCOEE RIVER GORGE BYPASS) APPALACHIA CORRIDOR "K" (PHASE 1)	23.060	\$300,000,000
PUTNAM	Safety	SR-135	(N. WILLOW AVE.) FROM WEST BROAD STREET TO WEST 12TH STREET	0.990	\$35,800,000
PUTNAM	Rural Access	SR-136	(S. JEFFERSON AVE.) FROM I-40 TO SR-111	2.230	\$20,070,000
RHEA	Local Bridges	0A024	HARRISON AVE. BRIDGE OVER ROARING CREEK	0.010	\$1,490,000
RHEA	Rural Access	SR-30	(OLD WASHINGTON HWY.) FROM US-27 (SR-29) TO WEST OF THE TENNESSEE RIVER BRIDGE	8.060	\$44,100,000
ROANE	Local Bridges	0B076	MAIN ST. BRIDGE OVER INDIAN CREEK	0.010	\$502,000
ROANE	Local Bridges	0A448	SCENIC DR. BRIDGE OVER I-40	0.010	\$1,709,000
ROANE	State Bridges	I-40	I-40 BRIDGE OVER CLINCH RIVER & NFA A774	0.010	\$2,893,000
ROANE	Local Bridges	01425	CANEY CREEK ROAD OVER CANEY CREEK, LM 3.94	0.000	\$1,192,000
ROANE	State Bridges	US-27 (SR-29)	US-HWY. 27 BRIDGE OVER SR-29 / SR-61	0.010	\$2,564,000
ROANE	Local Bridges	01226	PANSY HILL DR. BRIDGE OVER EMORY RIVER	0.010	\$1,418,000
ROANE	State Bridges	US-27 (SR-29)	S. ROANE ST. BRIDGE OVER EMORY RIVER	0.010	\$21,772,000
ROANE	Local Bridges	02374	POPLAR CREEK RD. BRIDGE OVER POPLAR CREEK	0.010	\$1,735,000

Data current as of 12/5/2016 47 of 60



County	Program	Route	Project Description	Length (mi.)	Est. Cost to Completion
ROANE	Rural Access	US-70 (SR-1)	FROM SR-382 TO MIDTOWN (SR-29)	3.530	\$26,500,000
ROBERTSON	Local Bridges	05353	EXPERIMENT STATION RD. BRIDGE OVER WARTRACE CREEK	0.010	\$686,000
ROBERTSON	Local Bridges	01021	CROSS PLAINS RD. BRIDGE OVER EMPSON BRANCH	0.010	\$62,000
ROBERTSON	Local Bridges	0A480	KINNEYS SCHOOL RD. BRIDGE OVER SULPHUR FORK CREEK	0.010	\$1,093,000
ROBERTSON	State Bridges	SR-49	SR-49 BRIDGE OVER CALEBS CREEK	0.010	\$820,000
ROBERTSON	State Bridges	SR-76	SR-76 BRIDGE OVER SULPHUR FORK CREEK	0.010	\$4,751,000
ROBERTSON	Interstate	I-24	RAMP IMPROVEMENTS EXIT 19 AND 24	3.140	\$8,800,000
ROBERTSON	Maintenance	I-65	WEIGH STATION	0.040	\$14,500,000
ROBERTSON	Rural Access	SR-76	FROM CHARLES DRIVE TO NEW HALL ROAD	2.070	\$2,620,800
RUTHERFORD	State Bridges	US-231 (SR- 10)	S. CHURCH ST. BRIDGE OVER CSX R/R	0.010	\$13,255,000
RUTHERFORD	State Bridges	US-41A (SR- 16)	S. MAIN ST. BRIDGE OVER KELLY CREEK	0.010	\$1,042,000
RUTHERFORD	State Bridges	SR-96	FRANKLIN RD. BRIDGE OVER BRANCH	0.010	\$695,000
RUTHERFORD	State Bridges	SR-99	BRADYVILLE PK. BRIDGE OVER MURRAY CREEK	0.010	\$449,000
RUTHERFORD	Urban Growth	SR-268	(N. THOMPSON LN.) FROM US-41/70S (SR-1) TO SR-10	4.310	\$25,600,000
RUTHERFORD	Urban Growth	SR-99	(NEW SALEM HIGHWAY), FROM CASON LANE TO I- 24 IN MURFREESBORO	2.130	\$30,800,000
RUTHERFORD	Urban Growth	SR-266	(W. JEFFERSON PIKE) FROM SR-102 TO EAST OF I-840	3.800	\$26,530,578
RUTHERFORD	Interstate	I-24	I-24 RAMP IMPROVEMENTS EXITS 66, 70, 81, 84 AND 89	15.710	\$22,200,000

Data current as of 12/5/2016 48 of 60





County	Program	Route	Project Description	Length (mi.)	Est. Cost to Completion
RUTHERFORD	Urban Growth	SR-99	(BRADYVILLE PIKE), FROM US-41 (SR-2, SE BROAD STREET) TO RUTHERFORD BOULEVARD IN MURFREESBORO	2.150	\$10,600,000
RUTHERFORD	Urban Growth	SR-99	(NEW SALEM HIGHWAY), FROM I-24 TO SR-96 (OLD FORT PARKWAY) IN MURFREESBORO	1.320	\$7,020,000
RUTHERFORD	Interstate	I-24	I-24 INTERCHANGE IMPROVEMENTS, 3 LOCATIONS EXIT 74, 78, AND 80	6.140	\$45,600,000
RUTHERFORD	Urban Growth	SR-99	(NEW SALEM HIGHWAY), FROM SW LOOP ROAD TO CASON LANE	1.970	\$26,900,000
SCOTT	Local Bridges	0A209	BLACK CREEK RD. BRIDGE OVER BRANCH	0.010	\$194,000
SCOTT	Local Bridges	02400	NIGGS CREEK RD. BRIDGE OVER SOUTHERN RAILWAY	0.010	\$463,000
SCOTT	Local Bridges	0A040	O AND W RD. BRIDGE OVER PINE CREEK	0.010	\$998,000
SCOTT	Local Bridges	0A137	ANGEL VALLEY RD. BRIDGE OVER JELLICO CREEK	0.010	\$638,000
SCOTT	Local Bridges	0A008	GRAVE HILL RIDGE RD. BRIDGE OVER PUNCHEONCAMP CREEK	0.010	\$178,000
SCOTT	Local Bridges	0A450	STANLEY CREEK RD. BRIDGE OVER STANLEY CREEK	0.010	\$551,000
SCOTT	Rural Access	US-27 (SR-29)	(ONEIDA BYPASS) FROM 5-LN SECTION NORTH OF ONEIDA TO 5-LN SECTION SOUTH OF ONEIDA	5.030	\$3,500,000
SCOTT	Rural Access	US-27 (SR-29)	(LON FOUST HWY.) FROM NORTH OF WOLF CREEK ROAD TO OLD US-27 AT ROBBINS (***) (RE-BUDGETED-ROW)	3.790	\$29,100,000
SCOTT	Rural Access	SR-52	(RUGBY HWY.) FROM MORGAN COUNTY LINE TO SR-29 (US-27) (***)	5.030	\$1,000,000
SEQUATCHIE, BLEDSOE	Rural Access	SR-28	FROM DUNLAP TO PIKEVILLE	17.330	\$2,000,000
SEVIER	Local Bridges	0A852	SPRUCE LN. BRIDGE OVER ROARING FORK CREEK	0.010	\$446,000

Data current as of 12/5/2016 49 of 60





County	Program	Route	Project Description	Length (mi.)	Est. Cost to Completion
SEVIER	State Bridges	US-321/421 (SR-71)	PARKWAY BRIDGE OVER W.FK.LITTLE PIGEON RIVER	0.010	\$4,115,000
SEVIER	Rural Access	US-321 (SR- 73)	(EAST PKWY.) FROM BUCKHORN ROAD TO SR-416 (PHASE 2) (***)	0.980	\$35,900,000
SEVIER	Rural Access	SR-XXX	(JAKE THOMAS CONNECTOR) FROM SR-449 TO SR-73 (US-321/441)	2.010	\$28,000,000
SEVIER	Rural Access	SR-449 EXT	(VETERANS BLVD.) FROM SR-35 TO ROBERT HENDERSON ROAD	0.390	\$17,000,000
SEVIER, JEFFERSON	Trade	US-411 (SR- 35)	(NEWPORT HWY.) FROM SIMS ROAD IN SEVIER COUNTY TO SR-92 (DICKEY ROAD) IN JEFFERSON COUNTY	4.440	\$35,300,000
SHELBY	State Bridges	SR-14	JACKSON AVE. BRIDGE OVER HARRISON CREEK	0.010	\$3,208,000
SHELBY	State Bridges	US-51 (SR-3)	THOMAS ST. BRIDGE OVER OVERFLOW	0.010	\$6,668,000
SHELBY	State Bridges	US-51 (SR-3)	THOMAS ST. BRIDGE OVER CNIC R/R	0.010	\$3,574,000
SHELBY	State Bridges	US-70/79 (SR- 1)	US-HWY. 70 / 79 BRIDGE OVER CLEAR CREEK	0.010	\$2,780,000
SHELBY	State Bridges	US-72 (SR-57)	POPLAR AVE. BRIDGE OVER CYPRESS CREEK	0.010	\$2,149,000
SHELBY	State Bridges	US-78 (SR-4)	LAMAR AVE. BRIDGE OVER RAMPS FROM I-240 & SR-4	0.010	\$3,355,000
SHELBY	Trade	US-78 (SR-4)	(LAMAR AVE.) FROM RAINES ROAD/PERKINS ROAD INTERCHANGE TO GETWELL ROAD (SR-176)	1.580	\$81,400,000
SHELBY	Urban Growth	SR-14	(AUSTIN PEAY HWY.) FROM EAST OF KERRVILLE- ROSEMARK ROAD TO TIPTON COUNTY LINE	4.240	\$20,000,000
SHELBY	Trade	US-78 (SR-4)	(LAMAR AVE.) FROM MISSISSIPPI STATE LINE TO SOUTH OF SHELBY DRIVE	1.510	\$42,000,000
SHELBY	Urban Growth	SR-14	(AUSTIN PEAY HWY.) FROM SR-385 (PAUL BARRETT PKWY) TO EAST OF KERRVILLE-ROSEMARK ROAD	4.780	\$20,000,000

Data current as of 12/5/2016 50 of 60





County	Program	Route	Project Description	Length (mi.)	Est. Cost to Completion
SHELBY	Interstate	I-40	FROM SR-177 (GERMANTOWN ROAD) TO 1.0 MILE EAST OF CANADA ROAD	3.810	\$47,000,000
SHELBY	Interstate	I-40	FROM 1.0 MILE EAST OF CANADA ROAD TO SR-205 (COLLIERVILLE-ARLINGTON ROAD)	3.880	\$40,000,000
SHELBY	Trade	US-78 (SR-4)	(LAMAR AVE.) FROM SOUTH OF SHELBY DRIVE TO RAINES/PERKINS ROAD INTERCHANGE	2.000	\$125,300,000
SHELBY	Interstate	I-240	FROM I-55 TO I-40 NEAR MIDTOWN (RE-BUDGETED-ROW)	5.920	\$51,000,000
SHELBY	Urban Growth	US-51 (SR-3)	(ELVIS PRESLEY BLVD.) FROM CRAFT ROAD TO SHELBY DRIVE	1.600	\$15,500,000
SHELBY	Urban Growth	US-64/70/79 (SR-1)	(SUMMER AVENUE) FROM 0.1 MILE NORTH OF SYCAMORE VIEW ROAD TO 0.1 MILE NORTH OF ELMORE ROAD	1.670	\$35,400,000
SHELBY	Interstate	I-240	INTERCHANGE AT AIRWAYS BLVD	0.480	\$42,000,000
SHELBY	Urban Growth	US-64/70/79 (SR-1)	(SUMMER AVENUE) FROM I-40 TO 0.1 MILE NORTH OF SYCAMORE VIEW ROAD	1.720	\$28,300,000
SHELBY, FAYETTE	Technology	SR-385	ITS EXPANSION FROM MM 7 TO MM 15	9.480	\$4,000,000
SHELBY, FAYETTE	Technology	I-269	ITS EXPANSION ON SR-385/I-269 FROM I-40 SOUTHWARD TO THE MISSISSIPPI STATE LINE	19.220	\$9,000,000
SMITH	State Bridges	I-40	I-40 BRIDGE OVER HICKMAN CREEK & NFA A156	0.010	\$2,953,000
SMITH	Local Bridges	1068	BRUSH CREEK RD BRIDGE OVER BRUSH CREEK	0.010	\$725,000
SMITH	State Bridges	SR-141	GRANT HWY. BRIDGE OVER SR-141 / I-40	0.010	\$2,585,000
SMITH	Local Bridges	0A028	OLD KEMP HOLLOW LN. BRIDGE OVER PEYTON CREEK	0.010	\$1,103,000
SMITH	State Bridges	I-40	I-40 BRIDGE OVER CANEY FORK RIVER	0.010	\$803,000
SMITH	Local Bridges	0A039	FRIENDSHIP HOLLOW LN. S. BRIDGE OVER LANKFORD BRANCH	0.010	\$86,000

Data current as of 12/5/2016 51 of 60



County	Program	Route	Project Description	Length (mi.)	Est. Cost to Completion
SMITH	Local Bridges	0A039	FRIENDSHIP HOLLOW LN. S. BRIDGE OVER LANKFORD BRANCH	0.010	\$493,000
SMITH	Local Bridges	02076	WEBSTER RD. BRIDGE OVER LITTLE INDIAN CREEK	0.010	\$853,000
SMITH	Local Bridges	0A039	FRIENDSHIP HOLLOW LN. S. BRIDGE OVER LANKFORD BRANCH	0.010	\$743,000
SMITH	Local Bridges	02084	GLADICE RD. BRIDGE OVER BRANCH	0.010	\$485,000
SMITH	Maintenance	I-40	"CANEY FORK RIVER" WELCOME CENTER RENOVATION	0.400	\$4,250,000
SMITH	Safety	US-70N (SR- 24)	ROCK FALL MITIGATION (NEAR CORDELL HULL BRIDGE)	0.670	\$6,000,000
STEWART	Local Bridges	0A467	COX HOLLOW RD. BRIDGE OVER STANDING ROCK CREEK	0.010	\$1,078,000
STEWART	Local Bridges	00945	BUMPUS MILLS RD. BRIDGE OVER MORGAN BRANCH	0.010	\$70,000
STEWART	Local Bridges	0A335	E. FORK LEATHERWOOD RD. BRIDGE OVER HARRIS BRANCH	0.010	\$145,000
STEWART	Local Bridges	01797	PLEASANT HILL RD BRIDGE OVER BLUE CREEK	0.010	\$169,000
STEWART	Local Bridges	0A380	UPPER STANDING ROCK RD. BRIDGE OVER TERRAPIN RUN BRANCH	0.010	\$16,000
SULLIVAN	Local Bridges	02599	DEVAULT BRIDGE RD. BRIDGE OVER MUDDY CREEK	0.010	\$2,689,000
SULLIVAN	State Bridges	SR-93	JOHN B. DENNIS HWY. BRIDGE OVER CSX R/R	0.010	\$2,081,000
SULLIVAN	Local Bridges	3930	STATE ST. BRIDGE OVER BEAVER CREEK	0.010	\$1,789,000
SULLIVAN	State Bridges	SR-355	INDUSTRY DR. BRIDGE OVER REEDY CREEK	0.010	\$2,831,000
SULLIVAN	Local Bridges	01375	MUDDY CREEK RD. BRIDGE OVER BOOHER CREEK	0.010	\$199,000

Data current as of 12/5/2016 52 of 60



County	Program	Route	Project Description	Length (mi.)	Est. Cost to Completion
SULLIVAN	Local Bridges	0A839	WYATT HOLLOW RD. BRIDGE OVER HARPERS CREEK	0.010	\$139,000
SULLIVAN	Local Bridges	0B419	OLD BLAIR GAP RD. BRIDGE OVER WALKER FORT CREEK	0.010	\$496,000
SULLIVAN	Local Bridges	0C534	MEADOW BROOKE LN. BRIDGE OVER REEDY CREEK	0.010	\$851,000
SULLIVAN	Local Bridges	0C473	REEDY CREEK LN. BRIDGE OVER REEDY CREEK	0.010	\$232,000
SULLIVAN	Local Bridges	0C835	HENRY RD. BRIDGE OVER MUDDY CREEK	0.010	\$473,000
SULLIVAN	Local Bridges	0A353	OLD CARDEN HOLLOW RD. BRIDGE OVER BACK CREEK	0.010	\$142,000
SULLIVAN	Local Bridges	01392	OLD SR-37 BRIDGE OVER INDIAN CREEK	0.010	\$1,243,000
SULLIVAN	State Bridges	SR-44	DRY BRANCH RD. BRIDGE OVER BRANCH	0.010	\$169,000
SULLIVAN	Local Bridges	0A456	8TH ST. BRIDGE OVER BEAVER CREEK	0.010	\$518,000
SULLIVAN	State Bridges	SR-36	FT. HENRY DR. BRIDGE OVER SOUTH HOLSTON RIVER, LM 5.02 (RL)	0.010	\$9,250,000
SULLIVAN	Local Bridges	02640	FORDTOWN RD. BRIDGE OVER CSX R/R	0.010	\$1,505,000
SULLIVAN	Local Bridges	03899	FORT ROBINSON DR, BRIDGE OVER DRY BRANCH, LM 0.39 IN KINGSPORT	0.010	\$3,541,000
SULLIVAN	State Bridges	SR-36	FT. HENRY DR. BRIDGE OVER SOUTH HOLSTON RIVER, LM 5.03 (LL)	0.010	\$12,829,000
SULLIVAN	Rural Access	SR-93	(SULLIVAN GARDENS PARKWAY) FROM SOUTH OF HORSE CREEK TO NORTH OF DERBY DRIVE (TPR OPTION 5, SPOT IMPROVEMENTS 4&5)	0.780	\$11,700,000
SULLIVAN	Urban Growth	SR-XXX	FROM US-11E (SR-34) NEAR BRISTOL MOTOR SPEEDWAY TO US-11W (SR-1) NEAR PINNACLE PARKWAY	4.750	\$85,000,000

Data current as of 12/5/2016 53 of 60





County	Program	Route	Project Description	Length (mi.)	Est. Cost to Completion
SULLIVAN	Urban Growth	SR-126	(MEMORIAL BLVD.) FROM EAST OF COOKS VALLEY ROAD TO I-81 IN KINGSPORT	4.370	\$50,100,000
SULLIVAN	Urban Growth	SR-126	(MEMORIAL BLVD.) FROM EAST CENTER STREET IN KINGSPORT TO EAST OF COOKS VALLEY ROAD	4.100	\$42,600,000
SULLIVAN	Technology	I-81	ITS EXPANSION ALONG I-81 BETWEEN I-26 (EXIT 57) INTERCHANGE AND VIRGINIA STATE LINE	18.780	\$1,780,000
SULLIVAN, WASHINGTON	Rural Access	SR-93	(SULLIVAN GARDENS PARKWAY) FROM MORGAN LANE IN WASHINGTON COUNTY TO SOUTH OF BAILEYTON ROAD IN SULLIVAN COUNTY (TPR OPTION 5, SPOT IMPROVEMENT)	0.720	\$2,934,668
SUMNER	State Bridges	US-31E (SR-6)	NASHVILLE PK. BRIDGE OVER W. FK STATION CAMP CREEK	0.010	\$4,222,000
SUMNER	State Bridges	SR-174	OLD US-31 E. BRIDGE OVER LITTLE TRAMMEL CREEK	0.010	\$1,432,000
SUMNER	State Bridges	US-31E (SR-6)	NASHVILLE PK. BRIDGE OVER E. FK STATION CAMP CREEK	0.010	\$3,775,000
SUMNER	Urban Growth	SR-386	INTERCHANGE ON SR-386 AT FOREST RETREAT ROAD	0.070	\$11,200,000
SUMNER	Urban Growth	US-31E (SR-6)	(BROADWAY) FROM EAST BROADWAY TO DOBBINS PIKE (SR-174)	0.750	\$4,400,000
SUMNER	Trade	SR-109	(PROPOSED SR-109 PORTLAND BYPASS) FROM SR-52, WEST OF PORTLAND, TO EXISTING SR-109, NORTH OF PORTLAND	4.220	\$34,100,000
SUMNER	Trade	SR-109	(PROPOSED SR-109 PORTLAND BYPASS) FROM EXISTING SR-109, SOUTH OF PORTLAND, TO SR-52, WEST OF PORTLAND	1.310	\$34,100,000
SUMNER	Urban Growth	SR-386	(VIETNAM VETERANS PARKWAY) TRANSIT MANAGED LANES & WIDENING FROM I-65 TO US- 31E (PHASE 1)	9.340	\$199,200,000
SUMNER, DAVIDSON	Local Bridges	0B375	OLD SHILOH RD, BRIDGE OVER MANSKER CREEK, LM 0.01	0.000	\$264,000

Data current as of 12/5/2016 54 of 60




County	Program	Route	Project Description	Length (mi.)	Est. Cost to Completion
TIPTON	Local Bridges	1473	OLD MEMPHIS RD. BRIDGE OVER BRANCH	0.010	\$562,000
TIPTON	Local Bridges	0A090	ANTIOCH-COTTON LAKE RD. BRIDGE OVER RICHLAND CREEK	0.010	\$200,000
TIPTON	Local Bridges	0A169	S. TERRY LANE RD. BRIDGE OVER HALL CREEK	0.010	\$488,000
TIPTON	Local Bridges	808	BRIDE RD. BRIDGE OVER ROCKY BRANCH	0.010	\$953,000
TIPTON	Local Bridges	0A188	MCLENNAN RD. BRIDGE OVER KELLY BRANCH	0.010	\$100,000
TIPTON	Local Bridges	05447	MAPLE RD. BRIDGE OVER BIG BRANCH CREEK	0.010	\$1,499,000
TIPTON	Local Bridges	1459	DUNLAP ORPHANAGE RD. BRIDGE OVER BRANCH	0.010	\$223,000
TIPTON	Local Bridges	808	BRIDE RD. BRIDGE OVER MATHIS CREEK	0.010	\$955,000
TIPTON	Local Bridges	0A118	SALEM RD. BRIDGE OVER BRANCH CREEK, LM 1.05	0.000	\$263,250
TIPTON	Local Bridges	0C001	HOLLY GROVE RD. BRIDGE OVER ADKINSON CREEK LM 4.74	0.010	\$1,456,393
TIPTON	Rural Access	SR-14	FROM NORTH OF SR-384 TO SR-59	4.390	\$24,804,000
TROUSDALE	Rural Access	SR-141	FROM HARTSVILLE PK CEDAR BLUFF INTERSECTION TO N OF SR-10	4.200	\$23,200,000
TROUSDALE, MACON	Safety	SR-10	(HARTSVILLE RD.) SAFETY IMPROVEMENTS FROM LAFAYETTE TO HARTSVILLE	10.760	\$2,000,000
UNICOI	Local Bridges	0A048	HENSLEY RD. BRIDGE OVER S INDIAN CREEK	0.010	\$524,000
UNICOI	State Bridges	SR-107	UNICOI DR. BRIDGE OVER INDIAN CREEK	0.010	\$2,849,000
UNICOI	Local Bridges	0A481	CARVER RD. BRIDGE OVER DRY CREEK	0.010	\$347,000
UNICOI	Local Bridges	0A601	LOCUST LN. BRIDGE OVER SOUTH INDIAN CREEK	0.010	\$476,000

Data current as of 12/5/2016 55 of 60



County	Program	Route	Project Description	Length (mi.)	Est. Cost to Completion
UNICOI	Local Bridges	0A051	TUMBLING CREEK RD. BRIDGE OVER SPIVEY CREEK	0.010	\$443,000
UNION	Local Bridges	0A122	BOWER HOLLOW RD. BRIDGE OVER BULL RUN CREEK	0.010	\$439,000
UNION	Local Bridges	1345	EDWARDS HOLLOW RD. BRIDGE OVER LITTLE BARREN CREEK	0.010	\$221,000
UNION	Local Bridges	0A128	LITTLE TATER VALLEY RD. BRIDGE OVER BULL RUN CREEK	0.010	\$160,000
UNION	Local Bridges	0A156	BEARD VALLEY RD. BRIDGE OVER RACCOON CREEK	0.010	\$184,000
UNION	Local Bridges	0A156	JOHNSON RD. BRIDGE OVER N FORK BULL RUN CREEK	0.010	\$200,000
UNION	Rural Access	SR-61	FROM MAYNARDVILLE TO LUTTRELL NORTH CITY LIMITS (***)	2.520	\$5,900,000
UNION	Rural Access	SR-33	FROM KNOX COUNTY LINE TO SOUTH OF SR-144 (LEFT)	5.470	\$38,465,587
VAN BUREN	Local Bridges	A090	PARK ROAD OVER FALL CREEK FALLS DAM OVERFLOW L.M. 2.72	0.200	\$1,000,000
WARREN	Local Bridges	1100	SHELBYVILLE RD. BRIDGE OVER SMALL BRANCH	0.010	\$617,000
WASHINGTON	Local Bridges	2575	TELFORD-NEW VICTORY RD. BRIDGE OVER LITTLE LIMESTONE CREEK	0.010	\$497,000
WASHINGTON	State Bridges	US-11E/321 (SR-34)	W. MARKET ST. BRIDGE OVER CSX R/R	0.010	\$2,236,000
WASHINGTON	State Bridges	SR-353	OLD SR-34 BRIDGE OVER LITTLE LIMESTONE CREEK	0.010	\$586,000
WASHINGTON	Local Bridges	0A674	NEW ST. BRIDGE OVER BRUSH CREEK	0.010	\$656,000
WASHINGTON	Local Bridges	3960	MILLIGAN HWY. BRIDGE OVER CSX R/R	0.010	\$5,915,000
WASHINGTON	Local Bridges	0A873	GARLAND RD. BRIDGE OVER LIMESTONE CREEK	0.010	\$482,000

Data current as of 12/5/2016 56 of 60



TN	TDOT Department of
	Transportation

County	Program	Route	Project Description	Length (mi.)	Est. Cost to Completion
WASHINGTON	Local Bridges	0B181	TOMMY CAMPBELL RD. BRIDGE OVER LITTLE CHEROKEE CREEK	0.010	\$533,000
WASHINGTON	Local Bridges	0B435	MAGNOLIA EXT. BRIDGE OVER CSX R/R	0.010	\$1,727,000
WASHINGTON	Local Bridges	1352	BOWMANTOWN RD. BRIDGE OVER CARSON CREEK	0.010	\$671,000
WASHINGTON	Local Bridges	0A918	JARRETT RD. BRIDGE OVER BRANCH	0.010	\$425,000
WASHINGTON	Local Bridges	2644	GRAY STATION RD. BRIDGE OVER FORD CREEK	0.010	\$425,000
WASHINGTON	Local Bridges	1335	GLENDALE RD. BRIDGE OVER BRANCH	0.010	\$608,000
WASHINGTON	Local Bridges	0A970	MILL ST. BRIDGE OVER LITTLE LIMESTONE CREEK	0.010	\$611,000
WASHINGTON	Local Bridges	0B099	LITTLE CASSI CREEK RD. BRIDGE OVER CASSI CREEK	0.010	\$575,000
WASHINGTON	Local Bridges	0C900	AUSTIN SPRINGS RD. BRIDGE OVER WATAUGA RIVER	0.010	\$893,000
WASHINGTON	Interstate	I-26	INTERCHANGE AT SR-354 (EXIT 17)	0.750	\$12,300,000
WASHINGTON	Rural Access	SR-93	(SULLIVAN GARDENS PARKWAY) FROM NORTH OF DAVIS ROAD TO NORTH OF FIRE HALL ROAD (TPR OPTION 5, SPOT IMPROVEMENT)	0.590	\$3,846,008
WASHINGTON	Rural Access	SR-XXX	(KNOB CREEK RD.) FROM SR-354 (BOONES CREEK RD.) TO MIZPAH HILLS DR.	1.980	\$39,500,000
WASHINGTON, SULLIVAN	Rural Access	SR-36	(FORT HENRY DR.) FROM SR-75 TO I-81	3.530	\$44,100,000
WAYNE	Local Bridges	0A141	SIMMONS BRANCH RD. BRIDGE OVER SIMMONS BRANCH	0.010	\$194,000
WAYNE	Local Bridges	0A312	WRIGHT RIDGE RD. BRIDGE OVER CYPRESS CREEK	0.010	\$652,000
WAYNE	Local Bridges	0A387	CROMWELL RIDGE RD. BRIDGE OVER BEAR CREEK	0.010	\$137,000

57 of 60 Data current as of 12/5/2016



County	Program	Route	Project Description	Length (mi.)	Est. Cost to Completion
WAYNE	Local Bridges	01767	HURRICANE CREEK RD. BRIDGE OVER HURRICANE CREEK	0.010	\$379,000
WAYNE	Local Bridges	0A280	HILL PKWY. BRIDGE OVER BUTLER CREEK	0.010	\$727,000
WAYNE	Local Bridges	0A303	ROCKY FORD RD. BRIDGE OVER HOLLY BRANCH	0.010	\$406,000
WEAKLEY	Local Bridges	815	RALSTON RD. BRIDGE OVER NORTH FORK OBION RIVER	0.010	\$2,818,000
WEAKLEY	Local Bridges	859	EVERGREEN ST. BRIDGE OVER OVERFLOW	0.010	\$1,057,000
WEAKLEY	Local Bridges	1610	LOWER SHARON RD. BRIDGE OVER TERRELL BRANCH	0.010	\$463,000
WEAKLEY	Local Bridges	0A666	RYAN RD. BRIDGE OVER CYPRESS CREEK	0.010	\$476,000
WEAKLEY	Local Bridges	1616	OLIVER RD. BRIDGE OVER CANE CREEK	0.010	\$400,000
WEAKLEY	State Bridges	SR-54	SR-54 BRIDGE OVER BRANCH	0.010	\$475,000
WEAKLEY	Local Bridges	0A235	THOMPSON CREEK RD. BRIDGE OVER THOMPSON CREEK, LM 0.23	0.000	\$262,566
WEAKLEY	Local Bridges	859	OLD SR-22 BRIDGE OVER MIDDLE FORK OBION RIVER, LM 10.31	0.010	\$838,950
WEAKLEY	Local Bridges	0A060	CHESTNUT GLADE RD. BRIDGE OVER RICHLAND CREEK	0.010	\$457,000
WEAKLEY	Local Bridges	859	EVERGREEN ST. BRIDGE OVER OVERFLOW	0.010	\$755,000
WHITE	Local Bridges	0A966	ROBERTS-MATTHEWS HWY. BRIDGE OVER POST OAK CREEK	0.010	\$2,378,000
WHITE	Local Bridges	0A966	OLD SR-42, BRIDGE OVER FALLING WATER RIVER, LM 6.74	0.000	\$1,383,750
WHITE	Rural Access	SR-111	(SPENCER HWY.) GRADE SEPARATION AT TAFT CHURCH ROAD IN SPARTA	0.040	\$7,200,000

Data current as of 12/5/2016 58 of 60



County	Program	Route	Project Description	Length (mi.)	Est. Cost to Completion
WILLIAMSON	State Bridges	US-31A/41A (SR-11)	HORTON HWY. BRIDGE OVER HARPETH RIVER	0.010	\$2,725,000
WILLIAMSON	State Bridges	US-31A/41A (SR-11)	NOLENSVILLE RD. BRIDGE OVER BRANCH	0.010	\$1,036,000
WILLIAMSON	State Bridges	US-31 (SR-6)	COLUMBIA PK. BRIDGE OVER WEST HARPETH RIVER	0.010	\$2,041,000
WILLIAMSON	State Bridges	US-31A/41A (SR-11)	HORTON HWY. BRIDGE OVER BRANCH	0.010	\$241,000
WILLIAMSON	State Bridges	US-31A/41A (SR-11)	NOLENSVILLE RD. BRIDGE OVER MC CANLESS BRANCH	0.010	\$2,482,000
WILLIAMSON	State Bridges	SR-96	MURFREESBORO RD. BRIDGE OVER MAYES CREEK	0.010	\$1,462,000
WILLIAMSON	State Bridges	US-31 (SR-6)	E. MAIN ST. BRIDGE OVER HARPETH RIVER	0.010	\$4,532,000
WILLIAMSON	State Bridges	US-31A/41A (SR-11)	NOLENSVILLE RD. BRIDGE OVER MILL CREEK	0.010	\$1,445,000
WILLIAMSON	State Bridges	SR-96	3RD AVE. S BRIDGE OVER HARPETH RIVER	0.010	\$3,250,000
WILLIAMSON	State Bridges	US-31 (SR-6)	COLUMBIA PK. BRIDGE OVER CSX R/R	0.010	\$2,809,000
WILLIAMSON	Urban Growth	SR-100	(FAIRVIEW BLVD.) FROM BOWIE LAKE RD. TO I-840	4.430	\$51,786,000
WILLIAMSON	Urban Growth	SR-397	(MACK C. HATCHER MEMORIAL BLVD.) FROM SOUTH OF SR-96 TO US-431 (SR-106) (NORTHWEST QUADRANT)	3.260	\$43,300,000
WILLIAMSON	Urban Growth	US-31 (SR-6)	(COLUMBIA PIKE) FROM I-840 IN THOMPSON'S STATION TO MACK HATCHER PARKWAY IN FRANKLIN	4.970	\$50,000,000
WILLIAMSON	Urban Growth	SR-397	(MACK C. HATCHER MEMORIAL PKWY.) FROM SR- 96 EAST OF FRANKLIN TO US-31 (SR-6, COLUMBIA PIKE) SOUTH OF FRANKLIN (SOUTHEAST QUADRANT)	3.190	\$35,000,000

Data current as of 12/5/2016 59 of 60





County	Program	Route	Project Description	Length (mi.)	Est. Cost to Completion
WILLIAMSON	Urban Growth	SR-96	(FRANKLIN RD.) FROM EAST OF SR-252 (WILSON PIKE) TO I-840 (***)	5.620	\$27,600,000
WILLIAMSON	Urban Growth	SR-96	(FRANKLIN RD.) FROM EAST OF ARNO ROAD TO EAST OF SR-252 (WILSON PIKE) (***)	5.800	\$37,500,000
WILLIAMSON	Interstate	I-65	INTERCHANGE AT SR-441 (MOORES LANE), RECONSTRUCTION	0.700	\$20,000,000
WILLIAMSON	Urban Growth	US-31 (SR-6)	(COLUMBIA PIKE) FROM FOWLKES STREET TO SR- 397 (MACK HATCHER PARKWAY)	1.870	\$23,562,000
WILLIAMSON, DAVIDSON	Urban Growth	US-31A/41A (SR-11)	(NOLENSVILLE PIKE) FROM SOUTH OF BURKITT ROAD TO NORTH OF MILL CREEK	1.770	\$50,400,000
WILLIAMSON, RUTHERFORD	Urban Growth	SR-96	FROM I-840 IN WILLIAMSON COUNTY TO VETERANS PARKWAY	6.910	\$45,420,000
WILSON	Urban Growth	SR-141	(HARTSVILLE PIKE) FROM SOUTH OF SPRING CREEK TO NORTH OF LOVERS LANE	1.570	\$6,500,000
WILSON	Trade	SR-109	FROM NORTH OF US-70 (SR-24) TO SOUTH OF DRY FORK CREEK	7.500	\$18,500,000
WILSON	Interstate	I-40	FROM SR-109 TO I-840	2.970	\$32,527,530
WILSON	Urban Growth	SR-171	(MT. JULIET RD.) FROM CENTRAL PIKE (SR-265) TO PROVIDENCE WAY	1.000	\$25,418,571
WILSON	Interstate	I-40	I-40 AT CENTRAL PIKE (SR-265) NEW INTERCHANGE	0.320	\$14,200,000
WILSON	Urban Growth	US-70 (SR-24)	(LEBANON ROAD) FROM PARK GLEN DRIVE TO BENDER'S FERRY ROAD	0.670	\$8,568,000
WILSON	Interstate	I-40	FROM I-840 TO US -70 (SR-26)	4.720	\$61,635,382
WILSON	Urban Growth	SR-141	(HARTSVILLE PIKE) FROM NORTH OF LOVERS LANE TO US-70 (SR-26)	1.820	\$14,700,000
WILSON, DAVIDSON	Urban Growth	SR-265	(CENTRAL PIKE, SR-265) FROM OLD HICKORY BOULEVARD (SR-45) TO MT. JULIET ROAD (SR-171)	5.420	\$68,292,000
				962 Projects	<b>Total Est.</b> \$10,507,484,522

Data current as of 12/5/2016 60 of 60